

This form should be completed by following the instructions provided in Section IV of the JD Form Instructional Guidebook.

|          | A. REPORT COMPLETION DATE FOR APPROVED JURISDICTIONAL DETERMINATION (JD): NOV 0 1 201   |
|----------|---|
| B.<br>Gl | DISTRICT OFFICE, FILE NAME, AND NUMBER: JD Form 1 of 2; SAC # 2011-00387 Burroughs and Chapin, Inc. / 26 ac en Dornoch Hwy Tract  |
| C.       | State: South Carolina County/parish/borough: Horry City: Little River Center coordinates of site (lat/long in degree decimal format): Lat. 33.8799° N, Long. 78.6039° W.  Universal Transverse Mercator: Name of nearest waterbody: AIWW  |
|          | Name of nearest Traditional Navigable Water (TNW) into which the aquatic resource flows: AIWW  Name of watershed or Hydrologic Unit Code (HUC): AIWW; HUC 3040207  Check if map/diagram of review area and/or potential jurisdictional areas is/are available upon request.  Check if other sites (e.g., offsite mitigation sites, disposal sites, etc) are associated with this action and are recorded on a different JD form.  |
| D.       | REVIEW PERFORMED FOR SITE EVALUATION (CHECK ALL THAT APPLY):  Office (Desk) Determination. Date: October 24, 2016  Field Determination. Date(s):  |
|          | CCTION II: SUMMARY OF FINDINGS RHA SECTION 10 DETERMINATION OF JURISDICTION.  |
|          | ere Are no "navigable waters of the U.S." within Rivers and Harbors Act (RHA) jurisdiction (as defined by 33 CFR part 329) in the view area. [Required]  Waters subject to the ebb and flow of the tide.  Waters are presently used, or have been used in the past, or may be susceptible for use to transport interstate or foreign commerc Explain:   |
| B.       | CWA SECTION 404 DETERMINATION OF JURISDICTION.  |
| Th       | ere Are "waters of the U.S." within Clean Water Act (CWA) jurisdiction (as defined by 33 CFR part 328) in the review area. [Required  |
|          | 1. Waters of the U.S.  a. Indicate presence of waters of U.S. in review area (check all that apply):  TNWs, including territorial seas  Wetlands adjacent to TNWs Relatively permanent waters² (RPWs) that flow directly or indirectly into TNWs Non-RPWs that flow directly or indirectly into TNWs Wetlands directly abutting RPWs that flow directly or indirectly into TNWs Wetlands adjacent to but not directly abutting RPWs that flow directly or indirectly into TNWs Wetlands adjacent to non-RPWs that flow directly or indirectly into TNWs |

# b. Identify (estimate) size of waters of the U.S. in the review area: linear feet:

Impoundments of jurisdictional waters

Non-wetland waters: Wetlands: 0.10 acres.

SECTION I: BACKGROUND INFORMATION

width (ft) and/or

acres.

c. Limits (boundaries) of jurisdiction based on: 1987 Delineation Manual, Pick List, Pick List Elevation of established OHWM (if known):

Isolated (interstate or intrastate) waters, including isolated wetlands

## Non-regulated waters/wetlands (check if applicable):<sup>3</sup>

Potentially jurisdictional waters and/or wetlands were assessed within the review area and determined to be not jurisdictional. Explain: Potential Jurisdictional features are doucmented on basis form 2 of 2 of this determination.

<sup>1</sup> Boxes checked below shall be supported by completing the appropriate sections in Section III below.

<sup>3</sup> Supporting documentation is presented in Section III.F.

<sup>&</sup>lt;sup>2</sup> For purposes of this form, an RPW is defined as a tributary that is not a TNW and that typically flows year-round or has continuous flow at least "seasonally" (e.g., typically 3 months).

# SECTION III: CWA ANALYSIS

### A. TNWs AND WETLANDS ADJACENT TO TNWs

The agencies will assert jurisdiction over TNWs and wetlands adjacent to TNWs. If the aquatic resource is a TNW, complete Section III.A.1 and Section III.D.1. only; if the aquatic resource is a wetland adjacent to a TNW, complete Sections III.A.1 and 2 and Section III.D.1.; otherwise, see Section III.B below.

#### 1. TNW

Identify TNW: Atlantic Intracoastal Waterway (AIWW).

Summarize rationale supporting determination: The AIWW is subject to ebb and flow of the tide.

#### 2. Wetland adjacent to TNW

Summarize rationale supporting conclusion that wetland is "adjacent": Wetlands located within the project area were determined to be adjacent to the offsite TNW (AIWW) by an offsite conveyance (Upland excavated ditch) that discharges directly into the TNW.

# B. CHARACTERISTICS OF TRIBUTARY (THAT IS NOT A TNW) AND ITS ADJACENT WETLANDS (IF ANY):

This section summarizes information regarding characteristics of the tributary and its adjacent wetlands, if any, and it helps determine whether or not the standards for jurisdiction established under *Rapanos* have been met.

The agencies will assert jurisdiction over non-navigable tributaries of TNWs where the tributaries are "relatively permanent waters" (RPWs), i.e. tributaries that typically flow year-round or have continuous flow at least seasonally (e.g., typically 3 months). A wetland that directly abuts an RPW is also jurisdictional. If the aquatic resource is not a TNW, but has year-round (perennial) flow, skip to Section III.D.2. If the aquatic resource is a wetland directly abutting a tributary with perennial flow, skip to Section III.D.4.

A wetland that is adjacent to but that does not directly abut an RPW requires a significant nexus evaluation. Corps districts and EPA regions will include in the record any available information that documents the existence of a significant nexus between a relatively permanent tributary that is not perennial (and its adjacent wetlands if any) and a traditional navigable water, even though a significant nexus finding is not required as a matter of law.

If the waterbody<sup>4</sup> is not an RPW, or a wetland directly abutting an RPW, a JD will require additional data to determine if the waterbody has a significant nexus with a TNW. If the tributary has adjacent wetlands, the significant nexus evaluation must consider the tributary in combination with all of its adjacent wetlands. This significant nexus evaluation that combines, for analytical purposes, the tributary and all of its adjacent wetlands is used whether the review area identified in the JD request is the tributary, or its adjacent wetlands, or both. If the JD covers a tributary with adjacent wetlands, complete Section III.B.1 for the tributary, Section III.B.2 for any onsite wetlands, and Section III.B.3 for all wetlands adjacent to that tributary, both onsite and offsite. The determination whether a significant nexus exists is determined in Section III.C below.

### 1. Characteristics of non-TNWs that flow directly or indirectly into TNW

| (i)  | General Area Conditions: Watershed size: Pick List; Drainage area: Pick List Average annual rainfall: inches Average annual snowfall: inches  |
|------|---|
| (ii) | Physical Characteristics:  (a) Relationship with TNW:  ☐ Tributary flows directly into TNW.  ☐ Tributary flows through Pick List tributaries before entering TNW.  Project waters are Pick List river miles from TNW.  Project waters are Pick List river miles from RPW.  Project waters are Pick List aerial (straight) miles from TNW.  Project waters are Pick List aerial (straight) miles from RPW.  Project waters cross or serve as state boundaries. Explain:  Identify flow route to TNW <sup>5</sup> : |

<sup>&</sup>lt;sup>4</sup> Note that the Instructional Guidebook contains additional information regarding swales, ditches, washes, and erosional features generally and in the arid West

<sup>&</sup>lt;sup>5</sup> Flow route can be described by identifying, e.g., tributary a, which flows through the review area, to flow into tributary b, which then flows into TNW.


|       |     | Tributary stream order, if known:   |   |
|-------|-----|---|---|
|       | (b) | General Tributary Characteristics (check all that apply):  Tributary is:  Natural  Artificial (man-made). Explain:  Manipulated (man-altered). Explain  | in:   |
|       |     | Tributary properties with respect to top of bank (estimate Average width: feet Average depth: feet Average side slopes: Pick List.  | ):  |
|       |     | Primary tributary substrate composition (check all that app Silts Sands Cobbles Gravel Bedrock Vegetation. Type/% cov   | ☐ Concrete ☐ Muck   |
| æ     |     | Tributary condition/stability [e.g., highly eroding, sloughin Presence of run/riffle/pool complexes. Explain: Tributary geometry: <b>Pick List.</b> Tributary gradient (approximate average slope): %   | ng banks]. Explain:   |
|       | (c) | Flow: Tributary provides for: Pick List Estimate average number of flow events in review area/yea Describe flow regime: Other information on duration and volume:   | ar: Pick List   |
|       |     | Surface flow is: Pick List. Characteristics: .  |   |
|       |     | Subsurface flow: Pick List. Explain findings:  Dye (or other) test performed:   |   |
|       |     | Tributary has (check all that apply):  Bed and banks  OHWM <sup>6</sup> (check all indicators that apply):  clear, natural line impressed on the bank  changes in the character of soil  shelving  vegetation matted down, bent, or absent  leaf litter disturbed or washed away  sediment deposition  water staining  other (list):  Discontinuous OHWM. <sup>7</sup> Explain: | the presence of litter and debris destruction of terrestrial vegetation the presence of wrack line sediment sorting scour multiple observed or predicted flow events abrupt change in plant community |
|       |     | oil or scum line along shore objects fine shell or debris deposits (foreshore)  | teral extent of CWA jurisdiction (check all that apply):<br>an High Water Mark indicated by:<br>survey to available datum;<br>physical markings;<br>wegetation lines/changes in vegetation types.     |
| (iii) | Cha | emical Characteristics: aracterize tributary (e.g., water color is clear, discolored, oily Explain: entify specific pollutants, if known:   | film; water quality; general watershed characteristics, etc.)   |

<sup>&</sup>lt;sup>6</sup>A natural or man-made discontinuity in the OHWM does not necessarily sever jurisdiction (e.g., where the stream temporarily flows underground, or where the OHWM has been removed by development or agricultural practices). Where there is a break in the OHWM that is unrelated to the waterbody's flow regime (e.g., flow over a rock outcrop or through a culvert), the agencies will look for indicators of flow above and below the break.

<sup>7</sup>Ibid.

|    | (IV)  | BIO   | logical Characteristics. Channel supports (check all that apply):  |
|----|-------|-------|--|
|    |       | H     | Riparian corridor. Characteristics (type, average width): Wetland fringe. Characteristics:   |
|    |       | H     | Habitat for:   |
|    |       | Ш     |  |
|    |       |       | Federally Listed species. Explain findings:  Fish/spawn areas. Explain findings:   |
|    |       |       | Other environmentally-sensitive species. Explain findings:   |
|    |       |       |  |
|    |       |       | Aquatic/wildlife diversity. Explain findings:  |
| 2  | CI.   |       | TNIN (L. C. L. L. L. C. TNIN)  |
| 2. | Cna   | aract | eristics of wetlands adjacent to non-TNW that flow directly or indirectly into TNW   |
|    | (i)   | Dhy   | rainal Characteristics   |
|    | (i)   |       | vsical Characteristics:  |
|    |       | (a)   | General Wetland Characteristics: Properties:   |
|    |       |       | 777 1 1 1  |
|    |       |       |  |
|    |       |       | Wetland type. Explain:   |
|    |       |       | Wetland quality. Explain:  |
|    | ,     |       | Project wetlands cross or serve as state boundaries. Explain:  |
|    |       | (b)   | Ganaral Flaw Palatianakin with Non TNW.  |
|    |       | (0)   | General Flow Relationship with Non-TNW: Flow is: Pick List. Explain:   |
|    |       |       | Flow is. Fick List. Explain.   |
|    |       |       | Surface flow is: Pick List   |
|    |       |       | Characteristics:   |
|    |       |       | Characteristics.   |
|    |       |       | Subsurface flow: Pick List. Explain findings: .  |
|    |       |       | Dye (or other) test performed:   |
|    |       |       | Bye (or other) test performed.   |
|    |       | (c)   | Wetland Adjacency Determination with Non-TNW:  |
|    |       | (0)   | Directly abutting  |
|    |       |       | Not directly abutting  |
|    |       |       | Discrete wetland hydrologic connection. Explain:   |
|    |       |       | Ecological connection. Explain:  |
|    |       |       | Separated by berm/barrier. Explain:  |
|    |       |       | Separated by behilvbarrier. Explain.   |
|    |       | (4)   | Proximity (Relationship) to TNW  |
|    |       | (u)   | Project wetlands are <b>Pick List</b> river miles from TNW.  |
|    |       |       | Project wettands are <b>Pick List</b> river limes from TNW.  Project waters are <b>Pick List</b> aerial (straight) miles from TNW. |
|    |       |       | Flow is from: Pick List.   |
|    |       |       | Estimate approximate location of wetland as within the <b>Pick List</b> floodplain.  |
|    |       |       | Estimate approximate location of wetland as within the Fick List moodplain.  |
|    | (ii)  | Che   | emical Characteristics:  |
|    | (11)  |       | racterize wetland system (e.g., water color is clear, brown, oil film on surface; water quality; general watershed                 |
|    |       | Cha   | characteristics; etc.). Explain:   |
|    |       | Ider  | tify specific pollutants, if known:  |
|    |       | idei  | tilly specific politicatios, it known.   |
|    | (iii) | Biol  | logical Characteristics. Wetland supports (check all that apply):  |
|    | ()    | П     | Riparian buffer. Characteristics (type, average width):  |
|    |       | П     | Vegetation type/percent cover. Explain: .  |
|    |       | П     | Habitat for:   |
|    |       |       | Federally Listed species. Explain findings:  |
|    |       |       | Fish/spawn areas. Explain findings:  |
|    |       |       | Other environmentally-sensitive species. Explain findings:   |
|    |       |       | Aquatic/wildlife diversity. Explain findings:  |
|    |       |       |  |
| 3. | Cha   | racti | eristics of all wetlands adjacent to the tributary (if any)  |
| ٥. | Cita  |       | wetland(s) being considered in the cumulative analysis: Pick List  |
|    |       |       | proximately ( ) acres in total are being considered in the cumulative analysis.  |
|    |       | 1 1 1 | justes in tour are come consisted in the cumulative analysis.  |





Summarize overall biological, chemical and physical functions being performed:

# C. SIGNIFICANT NEXUS DETERMINATION

A significant nexus analysis will assess the flow characteristics and functions of the tributary itself and the functions performed by any wetlands adjacent to the tributary to determine if they significantly affect the chemical, physical, and biological integrity of a TNW. For each of the following situations, a significant nexus exists if the tributary, in combination with all of its adjacent wetlands, has more than a speculative or insubstantial effect on the chemical, physical and/or biological integrity of a TNW. Considerations when evaluating significant nexus include, but are not limited to the volume, duration, and frequency of the flow of water in the tributary and its proximity to a TNW, and the functions performed by the tributary and all its adjacent wetlands. It is not appropriate to determine significant nexus based solely on any specific threshold of distance (e.g. between a tributary and its adjacent wetland or between a tributary and the TNW). Similarly, the fact an adjacent wetland lies within or outside of a floodplain is not solely determinative of significant nexus.

Draw connections between the features documented and the effects on the TNW, as identified in the Rapanos Guidance and discussed in the Instructional Guidebook. Factors to consider include, for example:

- Does the tributary, in combination with its adjacent wetlands (if any), have the capacity to carry pollutants or flood waters to TNWs, or to reduce the amount of pollutants or flood waters reaching a TNW?
- Does the tributary, in combination with its adjacent wetlands (if any), provide habitat and lifecycle support functions for fish and
  other species, such as feeding, nesting, spawning, or rearing young for species that are present in the TNW?
- Does the tributary, in combination with its adjacent wetlands (if any), have the capacity to transfer nutrients and organic carbon that support downstream foodwebs?
- Does the tributary, in combination with its adjacent wetlands (if any), have other relationships to the physical, chemical, or biological integrity of the TNW?

Note: the above list of considerations is not inclusive and other functions observed or known to occur should be documented below:

- 1. Significant nexus findings for non-RPW that has no adjacent wetlands and flows directly or indirectly into TNWs. Explain findings of presence or absence of significant nexus below, based on the tributary itself, then go to Section III.D:
- 2. Significant nexus findings for non-RPW and its adjacent wetlands, where the non-RPW flows directly or indirectly into TNWs. Explain findings of presence or absence of significant nexus below, based on the tributary in combination with all of its adjacent wetlands, then go to Section III.D:
- 3. Significant nexus findings for wetlands adjacent to an RPW but that do not directly abut the RPW. Explain findings of presence or absence of significant nexus below, based on the tributary in combination with all of its adjacent wetlands, then go to Section III.D:

Documentation for the Record only: Significant nexus findings for seasonal RPWs and/or wetlands abutting seasonal RPWs:

| D. | DETERMINATIONS OF JURISDICTIONAL FINDINGS | . THE SUBJECT | WATERS/WET | TLANDS ARE | (CHECK ALL |
|----|---|---------------|------------|------------|------------|
|    | THAT APPLY):                              |               |            |            |            |

| 1. | TNWs and A | Adjacent Wetlands.  | Check all that apply | and provide size | ze estimates in review area: |
|----|------------|---------------------|----------------------|------------------|------------------------------|
|    | TNWs:      | linear feet         | width (ft), Or,      | acres.           |                              |
|    | Wetlands   | adjacent to TNWs: 0 | 0.10 acres.          |                  |                              |

2. RPWs that flow directly or indirectly into TNWs.

| Tributaries of TNWs wh  | nere tributaries typica | lly flow year-round | are jurisdictional. | Provide data and ra | ationale indicati | ng tha |
|-------------------------|-------------------------|---------------------|---------------------|---------------------|-------------------|--------|
| tributary is perennial: |                         |                     |                     |                     |                   |        |

|          | ☐ Tributaries of TNW where tributaries have continuous flow "seasonally" (e.g., typically three months each year) are jurisdictional. Data supporting this conclusion is provided at Section III.B. Provide rationale indicating that tributary flows seasonally:  |
|----------|--|
|          | Provide estimates for jurisdictional waters in the review area (check all that apply):  Tributary waters: linear feet width (ft).  Other non-wetland waters: acres.  Identify type(s) of waters: .   |
| 3.       | Non-RPWs <sup>8</sup> that flow directly or indirectly into TNWs.  Waterbody that is not a TNW or an RPW, but flows directly or indirectly into a TNW, and it has a significant nexus with a TNW is jurisdictional. Data supporting this conclusion is provided at Section III.C.  |
|          | Provide estimates for jurisdictional waters within the review area (check all that apply):  Tributary waters: linear feet width (ft).  Other non-wetland waters: acres.  Identify type(s) of waters:   |
| 4.       | Wetlands directly abutting an RPW that flow directly or indirectly into TNWs.  Wetlands directly abut RPW and thus are jurisdictional as adjacent wetlands.  Wetlands directly abutting an RPW where tributaries typically flow year-round. Provide data and rationale indicating that tributary is perennial in Section III.D.2, above. Provide rationale indicating that wetland is directly abutting an RPW:  |
|          | Wetlands directly abutting an RPW where tributaries typically flow "seasonally." Provide data indicating that tributary is seasonal in Section III.B and rationale in Section III.D.2, above. Provide rationale indicating that wetland is directly abutting an RPW:   |
|          | Provide acreage estimates for jurisdictional wetlands in the review area: acres.   |
| 5.       | Wetlands adjacent to but not directly abutting an RPW that flow directly or indirectly into TNWs.  Wetlands that do not directly abut an RPW, but when considered in combination with the tributary to which they are adjacent and with similarly situated adjacent wetlands, have a significant nexus with a TNW are jurisidictional. Data supporting this conclusion is provided at Section III.C.   |
|          | Provide acreage estimates for jurisdictional wetlands in the review area: acres.   |
| 6.       | Wetlands adjacent to non-RPWs that flow directly or indirectly into TNWs.  Wetlands adjacent to such waters, and have when considered in combination with the tributary to which they are adjacent and with similarly situated adjacent wetlands, have a significant nexus with a TNW are jurisdictional. Data supporting this conclusion is provided at Section III.C.  |
|          | Provide estimates for jurisdictional wetlands in the review area: acres.   |
| 7.       | As a general rule, the impoundment of a jurisdictional tributary remains jurisdictional.  Demonstrate that impoundment was created from "waters of the U.S.," or  Demonstrate that water meets the criteria for one of the categories presented above (1-6), or  Demonstrate that water is isolated with a nexus to commerce (see E below).  Explain:  |
| SUC<br>U | DLATED [INTERSTATE OR INTRA-STATE] WATERS, INCLUDING ISOLATED WETLANDS, THE USE, GRADATION OR DESTRUCTION OF WHICH COULD AFFECT INTERSTATE COMMERCE, INCLUDING ANY CH WATERS (CHECK ALL THAT APPLY): 10 which are or could be used by interstate or foreign travelers for recreational or other purposes. from which fish or shellfish are or could be taken and sold in interstate or foreign commerce. which are or could be used for industrial purposes by industries in interstate commerce. Interstate isolated waters. Explain: Other factors. Explain: |

E.

<sup>&</sup>lt;sup>8</sup>See Footnote # 3.

 $<sup>^{9}</sup>$  To complete the analysis refer to the key in Section III.D.6 of the Instructional Guidebook.

<sup>&</sup>lt;sup>10</sup> Prior to asserting or declining CWA jurisdiction based solely on this category, Corps Districts will elevate the action to Corps and EPA HQ for review consistent with the process described in the Corps/EPA Memorandum Regarding CWA Act Jurisdiction Following Rapanos.

|    | Identify water body and summarize rationale supporting determination:   |  |  |  |
|----|---|--|--|--|
|    | Provide estimates for jurisdictional waters in the review area (check all that apply):  Tributary waters: linear feet width (ft).  Other non-wetland waters: acres. Identify type(s) of waters:  Wetlands: acres.   |  |  |  |
| F. | NON-JURISDICTIONAL WATERS, INCLUDING WETLANDS (CHECK ALL THAT APPLY):  ☐ If potential wetlands were assessed within the review area, these areas did not meet the criteria in the 1987 Corps of Engineers Wetland Delineation Manual and/or appropriate Regional Supplements.  ☐ Review area included isolated waters with no substantial nexus to interstate (or foreign) commerce.  ☐ Prior to the Jan 2001 Supreme Court decision in "SWANCC," the review area would have been regulated based solely on the "Migratory Bird Rule" (MBR). Documented on basis form 2 of 2  ☐ Waters do not meet the "Significant Nexus" standard, where such a finding is required for jurisdiction. Explain:  ☐ Other: (explain, if not covered above): |  |  |  |
|    | Provide acreage estimates for non-jurisdictional waters in the review area, where the <u>sole</u> potential basis of jurisdiction is the MBR factors (i.e., presence of migratory birds, presence of endangered species, use of water for irrigated agriculture), using best professional judgment (check all that apply):  Non-wetland waters (i.e., rivers, streams): linear feet width (ft).  Lakes/ponds: acres.  Other non-wetland waters: acres. List type of aquatic resource:  Wetlands: acres.   |  |  |  |
|    | Provide acreage estimates for non-jurisdictional waters in the review area that do not meet the "Significant Nexus" standard, where such a finding is required for jurisdiction (check all that apply):  Non-wetland waters (i.e., rivers, streams): linear feet, width (ft).  Lakes/ponds: acres.  Other non-wetland waters: acres. List type of aquatic resource:  Wetlands: acres.   |  |  |  |
| SE | CTION IV: DATA SOURCES.   |  |  |  |
|    | SUPPORTING DATA. Data reviewed for JD (check all that apply - checked items shall be included in case file and, where checked and requested, appropriately reference sources below):  Maps, plans, plots or plat submitted by or on behalf of the applicant/consultant: The project area is depicted on a plat submitted by the agent titled "Wetland Survey of/ TMS# 118-00-03-055".  Data sheets prepared/submitted by or on behalf of the applicant/consultant.  Office concurs with data sheets/delineation report.  Office does not concur with data sheets/delineation report.  Data sheets prepared by the Corps:  Corps navigable waters' study:  U.S. Geological Survey Hydrologic Atlas:  USGS NHD data.                          |  |  |  |
|    | USGS 8 and 12 digit HUC maps.  U.S. Geological Survey map(s). Cite scale & quad name: Calabash Quad; The USGS topographic survey information depicts the project area as forested.  USDA Natural Resources Conservation Service Soil Survey. Citation: Horry County Soil Survey Sheet 57; The project area is comprised of the hyric soil Leon.  National wetlands inventory map(s). Cite name: PFO1F; The NWI map depict the project area as palustrine forested wetland.  State/Local wetland inventory map(s):  FEMA/FIRM maps:  100-year Floodplain Elevation is: (National Geodectic Vertical Datum of 1929)   |  |  |  |
|    | Photographs: Aerial (Name & Date): Horry County Aerial Index 99:11226:98 and SCDNR 2006.  or Other (Name & Date): Site photos submitted by the agent.  Previous determination(s). File no. and date of response letter: SAC 2011-00387-3; letter dated August 1, 2011.  Applicable/supporting case law: Applicable/supporting scientific literature: Other information (please specify):  |  |  |  |



B. **ADDITIONAL COMMENTS TO SUPPORT JD**: The aquatic resource documented within this basis form is a jurisdictional freshwater wetlands that was determined to be adjacent to the offsite TNW. The boundary of the wetland continues offsite until it intersects with an upland excavated ditch that discharges directly into the offsite tributary.



This form should be completed by following the instructions provided in Section IV of the JD Form Instructional Guidebook.

# **SECTION I: BACKGROUND INFORMATION**

A. REPORT COMPLETION DATE FOR APPROVED JURISDICTIONAL DETERMINATION (JD): NOV 0 1 2016

 $B.\quad DISTRICT\ OFFICE,\ FILE\ NAME,\ AND\ NUMBER:\ JD\ Form\ 2 of\ 2;\ SAC\ \#\ 2011-00387;\ Burroughs\ and\ Chapin,\ Inc.\ /\ 26\ acre\ Glen\ Dornoch\ Hwy\ Tract$ 

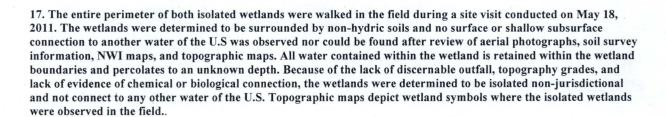
| Gle  | n Dornoch Hwy Tract  |
|------|--|
| C.   | PROJECT LOCATION AND BACKGROUND INFORMATION:  State: South Carolina County/parish/borough: Horry City: Little River  Center coordinates of site (lat/long in degree decimal format): Lat. 33.8799° N, Long78.6039° W.  Universal Transverse Mercator:  Name of nearest waterbody: AIWW  Name of nearest Traditional Navigable Water (TNW) into which the aquatic resource flows: AIWW  Name of watershed or Hydrologic Unit Code (HUC): AIWW; HUC 3040207  Check if map/diagram of review area and/or potential jurisdictional areas is/are available upon request.  Check if other sites (e.g., offsite mitigation sites, disposal sites, etc) are associated with this action and are recorded on a different JD form. |
|      | different 3D form.   |
| D.   | REVIEW PERFORMED FOR SITE EVALUATION (CHECK ALL THAT APPLY):  Office (Desk) Determination. Date: October 24, 2016  Field Determination. Date(s):   |
| SEC  | CTION II: SUMMARY OF FINDINGS  |
|      | RHA SECTION 10 DETERMINATION OF JURISDICTION.  |
|      | re Are no "navigable waters of the U.S." within Rivers and Harbors Act (RHA) jurisdiction (as defined by 33 CFR part 329) in the ew area. [Required]  Waters subject to the ebb and flow of the tide.  Waters are presently used, or have been used in the past, or may be susceptible for use to transport interstate or foreign commerce. Explain:   |
| В. ( | CWA SECTION 404 DETERMINATION OF JURISDICTION.   |
| The  | re Are no "waters of the U.S." within Clean Water Act (CWA) jurisdiction (as defined by 33 CFR part 328) in the review area. [Required   |
|      | 1. Waters of the U.S.  a. Indicate presence of waters of U.S. in review area (check all that apply):  TNWs, including territorial seas Wetlands adjacent to TNWs Relatively permanent waters² (RPWs) that flow directly or indirectly into TNWs Non-RPWs that flow directly or indirectly into TNWs Wetlands directly abutting RPWs that flow directly or indirectly into TNWs Wetlands adjacent to but not directly abutting RPWs that flow directly or indirectly into TNWs Wetlands adjacent to non-RPWs that flow directly or indirectly into TNWs Impoundments of jurisdictional waters Isolated (interstate or intrastate) waters, including isolated wetlands   |
|      | b. Identify (estimate) size of waters of the U.S. in the review area:  Non-wetland waters: linear feet: width (ft) and/or acres.  Wetlands: acres.   |
|      | c. Limits (boundaries) of jurisdiction based on: Pick List, Pick List, Pick List Elevation of established OHWM (if known):   |
|      | 2. Non-regulated waters/wetlands (check if applicable): <sup>3</sup>   |

Potentially jurisdictional waters and/or wetlands were assessed within the review area and determined to be not jurisdictional. Explain: The project area contains 2 isolated non-jurisdictional freshwater wetlands and 1 jurisdictional freshwater wetland. The jurisdictional wetland is assessed on JD form 1 of 2. The 2 isolated wetlands are situated next to Highway

<sup>3</sup> Supporting documentation is presented in Section III.F.

<sup>&</sup>lt;sup>1</sup> Boxes checked below shall be supported by completing the appropriate sections in Section III below.

<sup>&</sup>lt;sup>2</sup> For purposes of this form, an RPW is defined as a tributary that is not a TNW and that typically flows year-round or has continuous flow at least "seasonally" (e.g., typically 3 months).



## SECTION III: CWA ANALYSIS

#### A. TNWs AND WETLANDS ADJACENT TO TNWs

The agencies will assert jurisdiction over TNWs and wetlands adjacent to TNWs. If the aquatic resource is a TNW, complete Section III.A.1 and Section III.D.1. only; if the aquatic resource is a wetland adjacent to a TNW, complete Sections III.A.1 and 2 and Section III.D.1.; otherwise, see Section III.B below.

1. TNW

Identify TNW:

Summarize rationale supporting determination:

2. Wetland adjacent to TNW

Summarize rationale supporting conclusion that wetland is "adjacent":

#### B. CHARACTERISTICS OF TRIBUTARY (THAT IS NOT A TNW) AND ITS ADJACENT WETLANDS (IF ANY):

This section summarizes information regarding characteristics of the tributary and its adjacent wetlands, if any, and it helps determine whether or not the standards for jurisdiction established under *Rapanos* have been met.

The agencies will assert jurisdiction over non-navigable tributaries of TNWs where the tributaries are "relatively permanent waters" (RPWs), i.e. tributaries that typically flow year-round or have continuous flow at least seasonally (e.g., typically 3 months). A wetland that directly abuts an RPW is also jurisdictional. If the aquatic resource is not a TNW, but has year-round (perennial) flow, skip to Section III.D.2. If the aquatic resource is a wetland directly abutting a tributary with perennial flow, skip to Section III.D.4.

A wetland that is adjacent to but that does not directly abut an RPW requires a significant nexus evaluation. Corps districts and EPA regions will include in the record any available information that documents the existence of a significant nexus between a relatively permanent tributary that is not perennial (and its adjacent wetlands if any) and a traditional navigable water, even though a significant nexus finding is not required as a matter of law.

If the waterbody<sup>4</sup> is not an RPW, or a wetland directly abutting an RPW, a JD will require additional data to determine if the waterbody has a significant nexus with a TNW. If the tributary has adjacent wetlands, the significant nexus evaluation must consider the tributary in combination with all of its adjacent wetlands. This significant nexus evaluation that combines, for analytical purposes, the tributary and all of its adjacent wetlands is used whether the review area identified in the JD request is the tributary, or its adjacent wetlands, or both. If the JD covers a tributary with adjacent wetlands, complete Section III.B.1 for the tributary, Section III.B.2 for any onsite wetlands, and Section III.B.3 for all wetlands adjacent to that tributary, both onsite and offsite. The determination whether a significant nexus exists is determined in Section III.C below.

# 1. Characteristics of non-TNWs that flow directly or indirectly into TNW

Pick List:

General Area Conditions:

Watershed size:

Drainage area: Pick List Average annual rainfall: inches Average annual snowfall: inches (ii) Physical Characteristics: Relationship with TNW: Tributary flows directly into TNW. Tributary flows through Pick List tributaries before entering TNW. Project waters are Pick List river miles from TNW. Project waters are Pick List river miles from RPW. Project waters are Pick List aerial (straight) miles from TNW. Project waters are Pick List aerial (straight) miles from RPW. Project waters cross or serve as state boundaries. Explain: Identify flow route to TNW5: Tributary stream order, if known:

<sup>&</sup>lt;sup>4</sup> Note that the Instructional Guidebook contains additional information regarding swales, ditches, washes, and erosional features generally and in the arid West.

<sup>&</sup>lt;sup>5</sup> Flow route can be described by identifying, e.g., tributary a, which flows through the review area, to flow into tributary b, which then flows into TNW.

|       | (b) | General Tributary Characteristics (check all that apply):  Tributary is: Natural Artificial (man-made). Explain: Manipulated (man-altered). Explain:   |
|-------|-----|--|
|       |     | Tributary properties with respect to top of bank (estimate):  Average width: feet  Average depth: feet  Average side slopes: Pick List.  |
|       |     | Primary tributary substrate composition (check all that apply):  Silts Sands Concrete Cobbles Gravel Muck Bedrock Vegetation. Type/% cover: Other. Explain:  |
|       |     | Tributary condition/stability [e.g., highly eroding, sloughing banks]. Explain:  Presence of run/riffle/pool complexes. Explain:  Tributary geometry: Pick List.  Tributary gradient (approximate average slope): %  |
|       | (c) | Flow: Tributary provides for: Pick List Estimate average number of flow events in review area/year: Pick List Describe flow regime: Other information on duration and volume:  |
|       |     | Surface flow is: Pick List. Characteristics:   |
|       |     | Subsurface flow: Pick List. Explain findings:  Dye (or other) test performed:  |
|       |     | Tributary has (check all that apply):  Bed and banks  OHWM <sup>6</sup> (check all indicators that apply):  clear, natural line impressed on the bank changes in the character of soil shelving vegetation matted down, bent, or absent leaf litter disturbed or washed away sediment deposition water staining other (list):  Discontinuous OHWM. <sup>7</sup> Explain:   |
|       |     | If factors other than the OHWM were used to determine lateral extent of CWA jurisdiction (check all that apply):  High Tide Line indicated by:  Oil or scum line along shore objects  fine shell or debris deposits (foreshore)  physical markings/characteristics  tidal gauges  other (list):  Mean High Water Mark indicated by:  survey to available datum;  physical markings;  vegetation lines/changes in vegetation types. |
| (iii) | Cha | mical Characteristics: cacterize tributary (e.g., water color is clear, discolored, oily film; water quality; general watershed characteristics, etc.).  Explain: tify specific pollutants, if known:  |

<sup>&</sup>lt;sup>6</sup>A natural or man-made discontinuity in the OHWM does not necessarily sever jurisdiction (e.g., where the stream temporarily flows underground, or where the OHWM has been removed by development or agricultural practices). Where there is a break in the OHWM that is unrelated to the waterbody's flow regime (e.g., flow over a rock outcrop or through a culvert), the agencies will look for indicators of flow above and below the break.


Thid.

|    | (iv)  | Biol     | logical Characteristics. Channel supports (check all that apply):  |
|----|-------|----------|--|
|    |       |          | Riparian corridor. Characteristics (type, average width):  |
|    |       | $\vdash$ | Wetland fringe. Characteristics:   |
|    |       | $\Box$   | Habitat for:   |
|    |       |          | Federally Listed species. Explain findings:  |
|    |       |          | Fish/spawn areas. Explain findings:  |
|    |       |          | Other environmentally-sensitive species. Explain findings:   |
|    |       |          | Aquatic/wildlife diversity. Explain findings:  |
| 2. | Cha   | ract     | eristics of wetlands adjacent to non-TNW that flow directly or indirectly into TNW                                 |
|    | (i)   | Phy      | sical Characteristics:   |
|    | (-)   | (a)      |  |
|    |       |          | Properties:  |
|    |       |          | Wetland size: acres  |
|    |       |          | Wetland type. Explain:   |
|    |       |          | Wetland quality. Explain:  |
|    |       |          | Project wetlands cross or serve as state boundaries. Explain:  |
|    |       |          | región (1000, tagaige) a compressa del del porte del compressa del compressa del compressa del compressa del c     |
|    |       | (b)      | General Flow Relationship with Non-TNW:  |
|    |       |          | Flow is: Pick List. Explain:   |
|    |       |          | Surface Samin Dial I in  |
|    |       |          | Surface flow is: Pick List Characteristics:  |
|    |       |          | Characteristics.   |
|    |       |          | Subsurface flow: Pick List. Explain findings:  |
|    |       |          | Dye (or other) test performed:   |
|    |       |          | By (or salet) test performed.  |
|    |       | (c)      | Wetland Adjacency Determination with Non-TNW:  |
|    |       |          | ☐ Directly abutting  |
|    |       |          | Not directly abutting  |
|    |       |          | Discrete wetland hydrologic connection. Explain:   |
|    |       |          | Ecological connection. Explain:  |
|    |       |          | Separated by berm/barrier. Explain:  |
|    |       |          |  |
|    |       | (d)      | Proximity (Relationship) to TNW  |
|    |       | . /      | Project wetlands are Pick List river miles from TNW.   |
|    |       |          | Project waters are <b>Pick List</b> aerial (straight) miles from TNW.  |
|    |       |          | Flow is from: Pick List.   |
|    |       |          | Estimate approximate location of wetland as within the Pick List floodplain.                                       |
|    |       |          | * * * * * * * * * * * * * * * * * * *  |
|    | (ii)  |          | emical Characteristics:  |
|    |       | Cha      | racterize wetland system (e.g., water color is clear, brown, oil film on surface; water quality; general watershed |
|    |       |          | characteristics; etc.). Explain:   |
|    |       | Iden     | ntify specific pollutants, if known:   |
|    | (;;;) | Riol     | logical Characteristics. Wetland supports (check all that apply):  |
|    | (111) |          | Riparian buffer. Characteristics (type, average width):  |
|    |       | Ħ        | Vegetation type/percent cover. Explain:  |
|    |       | H        | Habitat for:   |
|    |       |          | Federally Listed species. Explain findings:  |
|    |       |          | Fish/spawn areas. Explain findings:  |
|    |       |          | Other environmentally-sensitive species. Explain findings:   |
|    |       |          | Aquatic/wildlife diversity. Explain findings:  |
|    |       |          |  |
| 3. | Cha   | racte    | eristics of all wetlands adjacent to the tributary (if any)  |
|    |       |          | wetland(s) being considered in the cumulative analysis: Pick List  |
|    |       |          | roximately ( ) acres in total are being considered in the cumulative analysis.                                     |





For each wetland, specify the following:



Summarize overall biological, chemical and physical functions being performed:

### C. SIGNIFICANT NEXUS DETERMINATION

A significant nexus analysis will assess the flow characteristics and functions of the tributary itself and the functions performed by any wetlands adjacent to the tributary to determine if they significantly affect the chemical, physical, and biological integrity of a TNW. For each of the following situations, a significant nexus exists if the tributary, in combination with all of its adjacent wetlands, has more than a speculative or insubstantial effect on the chemical, physical and/or biological integrity of a TNW. Considerations when evaluating significant nexus include, but are not limited to the volume, duration, and frequency of the flow of water in the tributary and its proximity to a TNW, and the functions performed by the tributary and all its adjacent wetlands. It is not appropriate to determine significant nexus based solely on any specific threshold of distance (e.g. between a tributary and its adjacent wetland or between a tributary and the TNW). Similarly, the fact an adjacent wetland lies within or outside of a floodplain is not solely determinative of significant nexus.

Draw connections between the features documented and the effects on the TNW, as identified in the *Rapanos* Guidance and discussed in the Instructional Guidebook. Factors to consider include, for example:

- Does the tributary, in combination with its adjacent wetlands (if any), have the capacity to carry pollutants or flood waters to TNWs, or to reduce the amount of pollutants or flood waters reaching a TNW?
- Does the tributary, in combination with its adjacent wetlands (if any), provide habitat and lifecycle support functions for fish and other species, such as feeding, nesting, spawning, or rearing young for species that are present in the TNW?
- Does the tributary, in combination with its adjacent wetlands (if any), have the capacity to transfer nutrients and organic carbon that support downstream foodwebs?
- Does the tributary, in combination with its adjacent wetlands (if any), have other relationships to the physical, chemical, or biological integrity of the TNW?

Note: the above list of considerations is not inclusive and other functions observed or known to occur should be documented below:

- 1. Significant nexus findings for non-RPW that has no adjacent wetlands and flows directly or indirectly into TNWs. Explain findings of presence or absence of significant nexus below, based on the tributary itself, then go to Section III.D:
- 2. Significant nexus findings for non-RPW and its adjacent wetlands, where the non-RPW flows directly or indirectly into TNWs. Explain findings of presence or absence of significant nexus below, based on the tributary in combination with all of its adjacent wetlands, then go to Section III.D:
- 3. Significant nexus findings for wetlands adjacent to an RPW but that do not directly abut the RPW. Explain findings of presence or absence of significant nexus below, based on the tributary in combination with all of its adjacent wetlands, then go to Section III.D:

Documentation for the Record only: Significant nexus findings for seasonal RPWs and/or wetlands abutting seasonal RPWs:

| D. | DETERMINATIONS OF JURISDICTIONAL FINDINGS. THE SUBJECT WATERS/WETLANDS ARE (CHECK A | LL |
|----|---|----|
|    | THAT APPLY):  |    |

| 1. | TNWs and Adjacent Wetlands.  | Check all that apply | and provide | size estimates in | review area: |
|----|------------------------------|----------------------|-------------|-------------------|--------------|
|    | TNWs: linear feet            | width (ft), Or,      | acres.      |                   |              |
|    | ☐ Wetlands adjacent to TNWs: | acres.               |             |                   |              |
|    | DDW 41 4 G II 41 - 1 II      | AL CONTENT           |             |                   |              |

2. RPWs that flow directly or indirectly into TNWs.

Tributaries of TNWs where tributaries typically flow year-round are jurisdictional. Provide data and rationale indicating that tributary is perennial:

|                  | Tributaries of TNW where tributaries have continuous flow "seasonally" (e.g., typically three months each year) are jurisdictional. Data supporting this conclusion is provided at Section III.B. Provide rationale indicating that tributary flows seasonally:   |
|------------------|---|
|                  | Provide estimates for jurisdictional waters in the review area (check all that apply):  Tributary waters: linear feet width (ft).  Other non-wetland waters: acres.  Identify type(s) of waters:  |
| 3.               | Non-RPWs <sup>8</sup> that flow directly or indirectly into TNWs.  Waterbody that is not a TNW or an RPW, but flows directly or indirectly into a TNW, and it has a significant nexus with a TNW is jurisdictional. Data supporting this conclusion is provided at Section III.C.   |
|                  | Provide estimates for jurisdictional waters within the review area (check all that apply):  Tributary waters: linear feet width (ft).  Other non-wetland waters: acres.  Identify type(s) of waters: .  |
| 4.               | Wetlands directly abutting an RPW that flow directly or indirectly into TNWs.  Wetlands directly abut RPW and thus are jurisdictional as adjacent wetlands.  Wetlands directly abutting an RPW where tributaries typically flow year-round. Provide data and rationale indicating that tributary is perennial in Section III.D.2, above. Provide rationale indicating that wetland is directly abutting an RPW:   |
|                  | Wetlands directly abutting an RPW where tributaries typically flow "seasonally." Provide data indicating that tributary is seasonal in Section III.B and rationale in Section III.D.2, above. Provide rationale indicating that wetland is directly abutting an RPW:  |
|                  | Provide acreage estimates for jurisdictional wetlands in the review area: acres.  |
| 5.               | Wetlands adjacent to but not directly abutting an RPW that flow directly or indirectly into TNWs.  Wetlands that do not directly abut an RPW, but when considered in combination with the tributary to which they are adjacent and with similarly situated adjacent wetlands, have a significant nexus with a TNW are jurisidictional. Data supporting this conclusion is provided at Section III.C.  |
|                  | Provide acreage estimates for jurisdictional wetlands in the review area: acres.  |
| 6.               | Wetlands adjacent to non-RPWs that flow directly or indirectly into TNWs.  Wetlands adjacent to such waters, and have when considered in combination with the tributary to which they are adjacent and with similarly situated adjacent wetlands, have a significant nexus with a TNW are jurisdictional. Data supporting this conclusion is provided at Section III.C.   |
|                  | Provide estimates for jurisdictional wetlands in the review area: acres.  |
| 7.               | Impoundments of jurisdictional waters.  As a general rule, the impoundment of a jurisdictional tributary remains jurisdictional.  Demonstrate that impoundment was created from "waters of the U.S.," or  Demonstrate that water meets the criteria for one of the categories presented above (1-6), or  Demonstrate that water is isolated with a nexus to commerce (see E below).  Explain:   |
| DE<br>SUC<br>III | OLATED [INTERSTATE OR INTRA-STATE] WATERS, INCLUDING ISOLATED WETLANDS, THE USE, GRADATION OR DESTRUCTION OF WHICH COULD AFFECT INTERSTATE COMMERCE, INCLUDING ANY CH WATERS (CHECK ALL THAT APPLY): 10 which are or could be used by interstate or foreign travelers for recreational or other purposes. from which fish or shellfish are or could be taken and sold in interstate or foreign commerce. which are or could be used for industrial purposes by industries in interstate commerce. Interstate isolated waters. Explain:  Other factors. Explain: |

E.

To complete the analysis refer to the key in Section III.D.6 of the Instructional Guidebook.
 Prior to asserting or declining CWA jurisdiction based solely on this category, Corps Districts will elevate the action to Corps and EPA HQ for review consistent with the process described in the Corps/EPA Memorandum Regarding CWA Act Jurisdiction Following Rapanos.

|    | Identify water body and summarize rationale supporting determination:  |  |  |  |  |
|----|--|--|--|--|--|
|    | Provide estimates for jurisdictional waters in the review area (check all that apply):  Tributary waters: linear feet width (ft).  Other non-wetland waters: acres.  Identify type(s) of waters:  Wetlands: acres.   |  |  |  |  |
| F. | NON-JURISDICTIONAL WATERS, INCLUDING WETLANDS (CHECK ALL THAT APPLY):  ☐ If potential wetlands were assessed within the review area, these areas did not meet the criteria in the 1987 Corps of Engineers Wetland Delineation Manual and/or appropriate Regional Supplements.  ☐ Review area included isolated waters with no substantial nexus to interstate (or foreign) commerce.  ☐ Prior to the Jan 2001 Supreme Court decision in "SWANCC," the review area would have been regulated based solely on the "Migratory Bird Rule" (MBR).  ☐ Waters do not meet the "Significant Nexus" standard, where such a finding is required for jurisdiction. Explain:  ☐ Other: (explain, if not covered above):  |  |  |  |  |
|    | Provide acreage estimates for non-jurisdictional waters in the review area, where the <u>sole</u> potential basis of jurisdiction is the MBR factors (i.e., presence of migratory birds, presence of endangered species, use of water for irrigated agriculture), using best professional judgment (check all that apply):  Non-wetland waters (i.e., rivers, streams): linear feet width (ft).  Lakes/ponds: acres.  Other non-wetland waters: acres. List type of aquatic resource:  Wetlands: 0.30 (Wetland 1) + 1.85 (Wetland 2)= 2.15 acres.  |  |  |  |  |
|    | Provide acreage estimates for non-jurisdictional waters in the review area that do not meet the "Significant Nexus" standard, where such a finding is required for jurisdiction (check all that apply):  Non-wetland waters (i.e., rivers, streams): linear feet, width (ft).  Lakes/ponds: acres.  Other non-wetland waters: acres. List type of aquatic resource:  Wetlands: acres.  |  |  |  |  |
| SE | CTION IV: DATA SOURCES.  |  |  |  |  |
| A  | SUPPORTING DATA. Data reviewed for JD (check all that apply - checked items shall be included in case file and, where checked and requested, appropriately reference sources below):  Maps, plans, plots or plat submitted by or on behalf of the applicant/consultant: The project are is depicted on a plat submitted by the agent titled "Wetland Survey of/ TMS # 118-00-03-055.  Data sheets prepared/submitted by or on behalf of the applicant/consultant.  Office concurs with data sheets/delineation report.  Office does not concur with data sheets/delineation report.  Data sheets prepared by the Corps:  Corps navigable waters' study:  U.S. Geological Survey Hydrologic Atlas:  USGS NHD data.  USGS NHD data.  USGS 8 and 12 digit HUC maps.  U.S. Geological Survey map(s). Cite scale & quad name: Calabash Quad; The USGS topographic survey information depicts the project area as forested area.  USDA Natural Resources Conservation Service Soil Survey. Citation: Horry County Soil Survey Sheet 57; The project area is comprised of the hyric soil Leon.  National wetlands inventory map(s). Cite name: PFO1F; The NWI map depicts the project area as palustrice forested |  |  |  |  |
|    | wetland.  State/Local wetland inventory map(s):  FEMA/FIRM maps:  100-year Floodplain Elevation is: (National Geodectic Vertical Datum of 1929)  Photographs: Aerial (Name & Date): Horry County Aerial Index 99:11226:98 and SCDNR 2006.  or ☑ Other (Name & Date): Site photos submitted by the agent.  Previous determination(s). File no. and date of response letter: SAC 2011-00387-3; letter dated August 1, 2011.  Applicable/supporting case law:  Applicable/supporting scientific literature:  Other information (please specify):  2014 Horry County LIDAR / Hillshade dataset confirmed the isolated status of wetlands 1 & 2.  |  |  |  |  |

