#### JOINT PUBLIC NOTICE

#### CHARLESTON DISTRICT, CORPS OF ENGINEERS 69A Hagood Avenue Charleston, South Carolina 29403-5107 and THE S.C. DEPARTMENT OF HEALTH AND ENVIRONMENTAL CONTROL Office of Ocean and Coastal Resource Management 1362 McMillan Avenue, Suite 400 Charleston, South Carolina 29405

REGULATORY DIVISION Refer to: P/N SAC-2017-00792

30 June 2017

Pursuant to Section 10 of the Rivers and Harbors Act of 1899 (33 U.S.C. 403), Sections 401 and 404 of the Clean Water Act (33 U.S.C. 1344), and the South Carolina Coastal Zone Management Act (48-39-10 <u>et.seq.</u>), an application has been submitted to the Department of the Army and the S.C. Department of Health and Environmental Control by

#### Mayor John Tecklenburg City of Charleston 2 George Street South Carolina, South Carolina 29401

and

Mr. Dan Battista Leucadia Coast Properties, LLC 11777 San Vicente Boulevard Los Angeles, California 90049

for a permit to fill 0.56 acres of tidal wetlands and construct a public dock in the

Charleston Harbor/Cooper River

located off Concord Street between Cumberland Street and Vendue Range in Charleston, Charleston County, South Carolina (Latitude: 32.77983°N, Longitude: -79.92521°W), Charleston Quad.

In order to give all interested parties an opportunity to express their views

#### NOTICE

is hereby given that written statements regarding the proposed work will be received by the **Corps** until

#### 15 Days from the Date of this Notice,

and SCDHEC will receive written statements regarding the proposed work until

#### 30 Days from the Date of this Notice

from those interested in the activity and whose interests may be affected by the proposed work.

The proposed work consists of constructing an expansion to the existing Joseph P. Riley, Jr. Waterfront Park to include a new pubic dock/marina within the Charleston Harbor/Cooper River. In detail, the proposed project consist of placing 8,000 cubic yards of fill material into 0.56 acres of tidal wetlands to construct the park expansion and temporarily impacting approximately 0.30 acres of tidal wetlands during this construction. The proposed dock marina will permanently shad 0.25 acers of tidal wetlands and open water. The City's existing 48" drainage pipe on the southern edge of the project site would be extended under the proposed fill and includes a rock scour apron at the end of the pipe. The project purpose is to provide a continuation of the City's River Walkway and create additional pubic waterfront space to include access by boat.

The applicants propose to mitigate for impacts to wetlands and/or waters of the United States by preserving an approximately 486 acre site within Copahee Sound consisting of open water, tidal wetlands, and forested uplands located in Mt. Pleasant, Charleston County, South Carolina (Latitude: 32.864951°N, Longitude: -79.753939 °W) (TMS No. 614-00-00-008). The applicants propose that the mitigation site property owners retain their ownership under a Kings Grant while the East Cooper Land Trust serves as the Conservation Easement holder. An existing oyster mariculture lease is proposed to continue within the mitigation site, and existing plans to construct a dock and boardwalks within the mitigation site are also proposed.

See Attached Figures 1-14.

### NOTE: This public notice and associated plans are available on the Corps' website at: <a href="http://www.sac.usace.army.mil/Missions/Regulatory/PublicNotices">http://www.sac.usace.army.mil/Missions/Regulatory/PublicNotices</a> .

The District Engineer has concluded that the discharges associated with this project, both direct and indirect, should be reviewed by the South Carolina Department of Health and Environmental Control in accordance with provisions of Section 401 of the Clean Water Act. As such, this notice constitutes a request, on behalf of the applicant, for certification that this project will comply with applicable effluent limitations and water quality standards. The work shown on this application must also be certified as consistent with applicable provisions of the Coastal Zone Management Program (15 CFR 930). This activity may also require evaluation for compliance with the S. C. Construction in Navigable Waters Permit Program. State review, permitting and certification is conducted by the S. C. Department of Health and Environmental Control. The District Engineer will not process this application to a conclusion until such certifications are received. The applicant is hereby advised that supplemental information may be required by the State to facilitate the review.

This notice initiates the Essential Fish Habitat (EFH) consultation requirements of the Magnuson-Stevens Fishery Conservation and Management Act. Implementation of the proposed project would impact 1.11 acres of estuarine substrates and emergent wetlands utilized by various life stages of species comprising the shrimp, snapper-grouper management complexes, and migratory sharks. The District Engineer's initial determination is that the proposed action would not have a substantial individual or cumulative adverse impact on EFH or fisheries managed by the South Atlantic Fishery Management Council and the National Marine Fisheries Service (NMFS). The District Engineer's final determination relative to project impacts and the need for mitigation measures is subject to review by and coordination with the NMFS.

Pursuant to the Section 7 of the Endangered Species Act of 1973 (as amended), the Corps has reviewed the project area, examined all information provided by the applicant, and the District Engineer has determined that the project <u>is not likely to adversely affect</u> any Federally endangered, threatened, or proposed species or result in the destruction or adverse modification of proposed critical habitat. This public notice serves as a request for written concurrence from the U.S. Fish and Wildlife Service and/or the National Marine Fisheries Service on this determination.

Pursuant to Section 106 of the National Historic Preservation Act (NHPA), this public notice also constitutes a request to Indian Tribes to notify the District Engineer of any historic properties of religious and cultural significance to them that may be affected by the proposed undertaking.

In accordance with Section 106 of the NHPA, the District Engineer has consulted South Carolina ArchSite (GIS), for the presence or absence of historic properties (as defined in 36 C.F.R. 800.16)(l)(1)), and has initially determined that historic properties, are present; moreover, these historic properties may be affected by the undertaking. This public notice serves to notify the State Historic Preservation Office that the Corps plans to initiate Section 106 consultation on these historic properties. Individuals or groups who would like to be consulting parties for the purposes of the NHPA should make such a request to the Corps in writing within 30 days of this public notice. To ensure that other historic properties that the District Engineer is not aware of are not overlooked, this public notice also serves as a request to the State Historic Preservation Office and other interested parties to provide any information they may have with regard to historic properties.

The District Engineer's final eligibility and effect determination will be based upon coordination with the SHPO and/or THPO, as appropriate and required and with full consideration given to the proposed undertaking's potential direct and indirect effects on historic properties within the Corps-identified permit area.

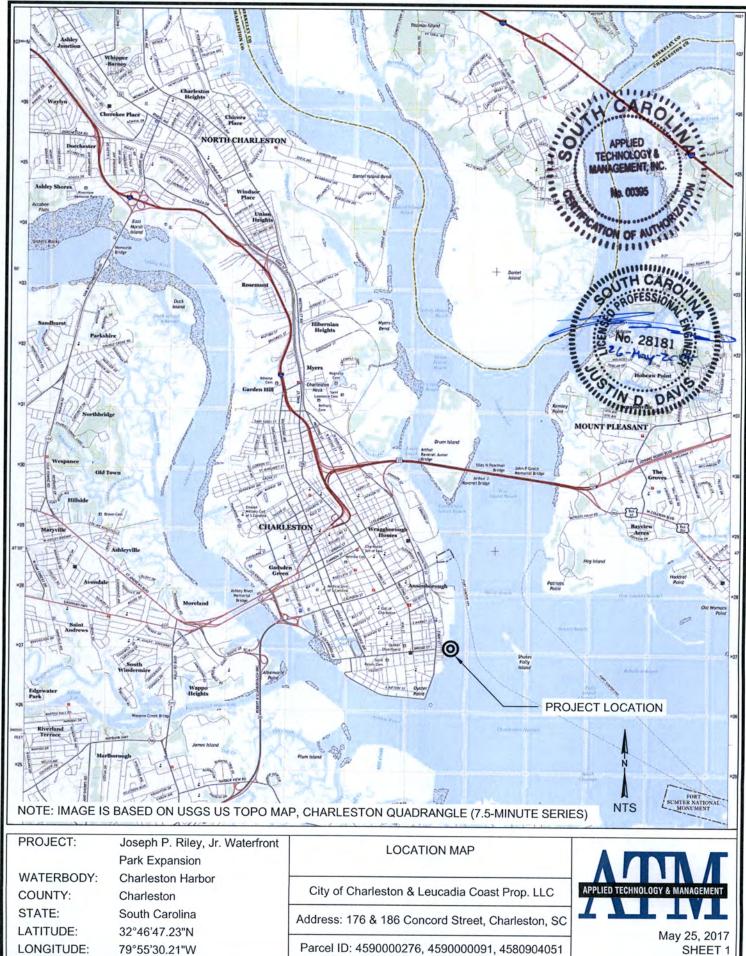
Any person may request, in writing, within the comment period specified in this notice, that a public hearing be held to consider this application. Requests for a public hearing shall state, with particularity, the reasons for holding a public hearing.

The decision whether to issue a permit will be based on an evaluation of the probable impact including cumulative impacts of the activity on the public interest and will include application of the guidelines promulgated by the Administrator, Environmental Protection Agency (EPA), under authority of Section 404(b) of the Clean Water Act and, as appropriate, the criteria established under authority of Section 102 of the Marine Protection, Research and Sanctuaries Act of 1972, as amended. That decision will reflect the national concern for both protection and utilization of important resources. The benefit which reasonably may be expected to accrue from the project must be balanced against its reasonably foreseeable detriments. All factors which may be relevant to the project will be considered including the cumulative effects thereof; among those are conservation, economics, aesthetics, general environmental concerns, wetlands, historic properties, fish and wildlife values, flood hazards, flood plain values, land use, navigation, shoreline erosion and accretion, recreation, water supply and conservation, water quality, energy needs, safety, food and fiber production and, in general, the needs and welfare of the people. A permit will be granted unless the District Engineer determines that it would be contrary to the public interest. In cases of conflicting property rights, the Corps cannot undertake to adjudicate rival claims.

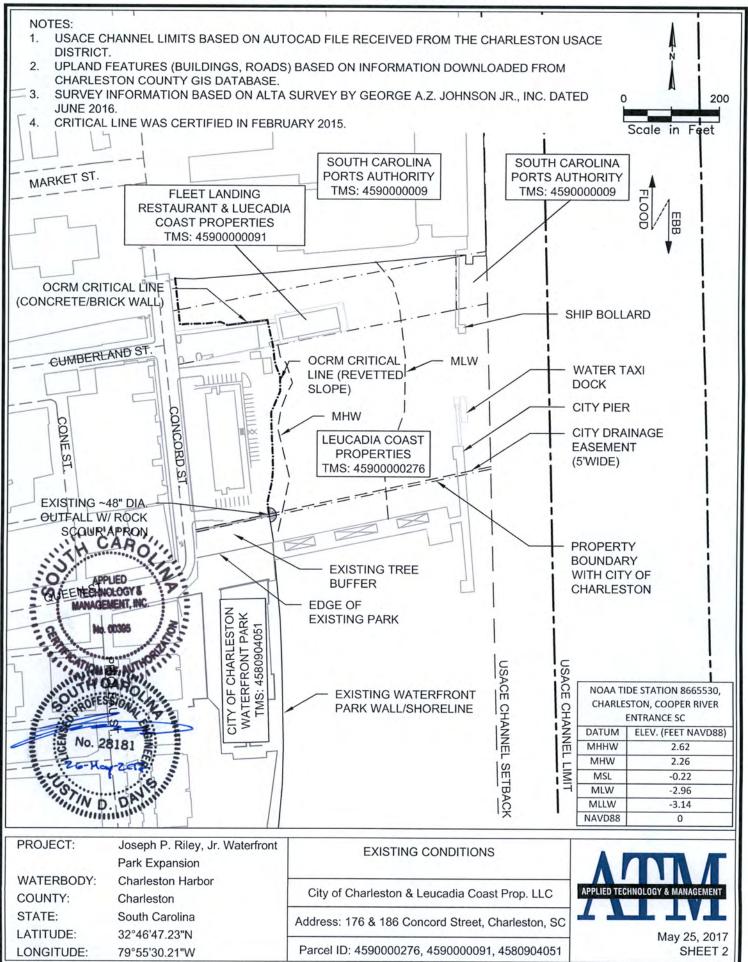
The Corps is soliciting comments from the public; Federal, state, and local agencies and officials; Indian Tribes; and other interested parties in order to consider and evaluate the impacts of this activity. Any comments received will be considered by the Corps to determine whether to issue, modify, condition or deny a permit for this project. To make this decision, comments are used to assess impacts on endangered species, historic properties, water quality, general environmental effects, and the other public interest factors listed above. Comments are used in the preparation of an Environmental Assessment and/or an Environmental Impact Statement pursuant to the National Environmental Policy Act. Comments are also used to determine the need for a public hearing and to determine the overall public interest of the activity. **Please submit comments in writing, identifying the project of interest by public notice number, to the following address:** 

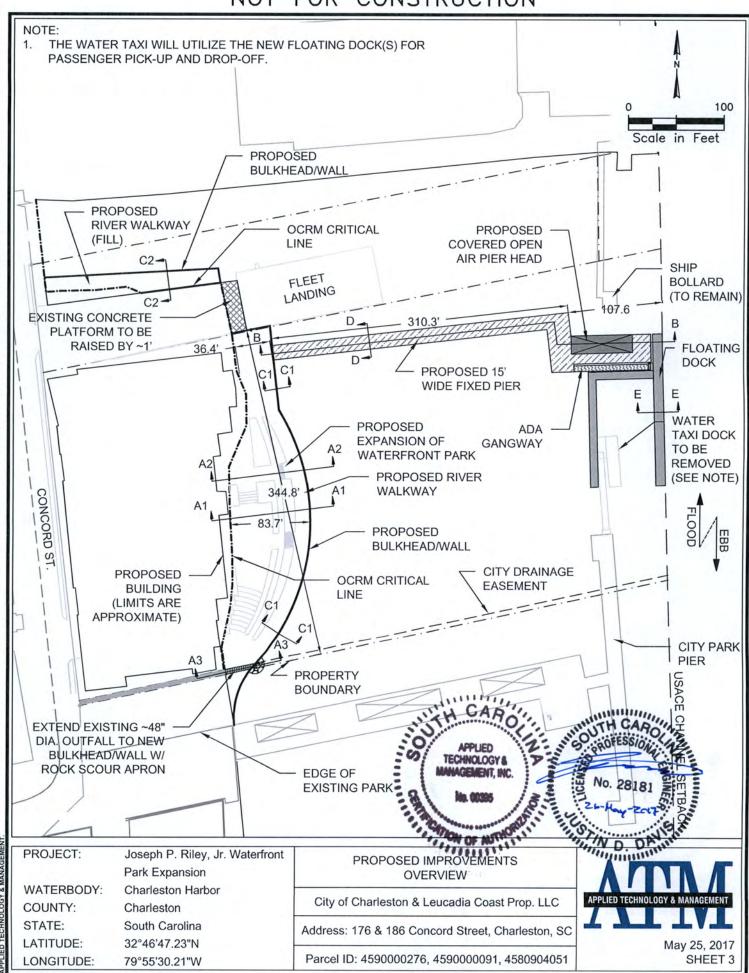
#### U.S. Army Corps of Engineers ATTN: REGULATORY DIVISION 69A Hagood Avenue Charleston, South Carolina 29403-5107

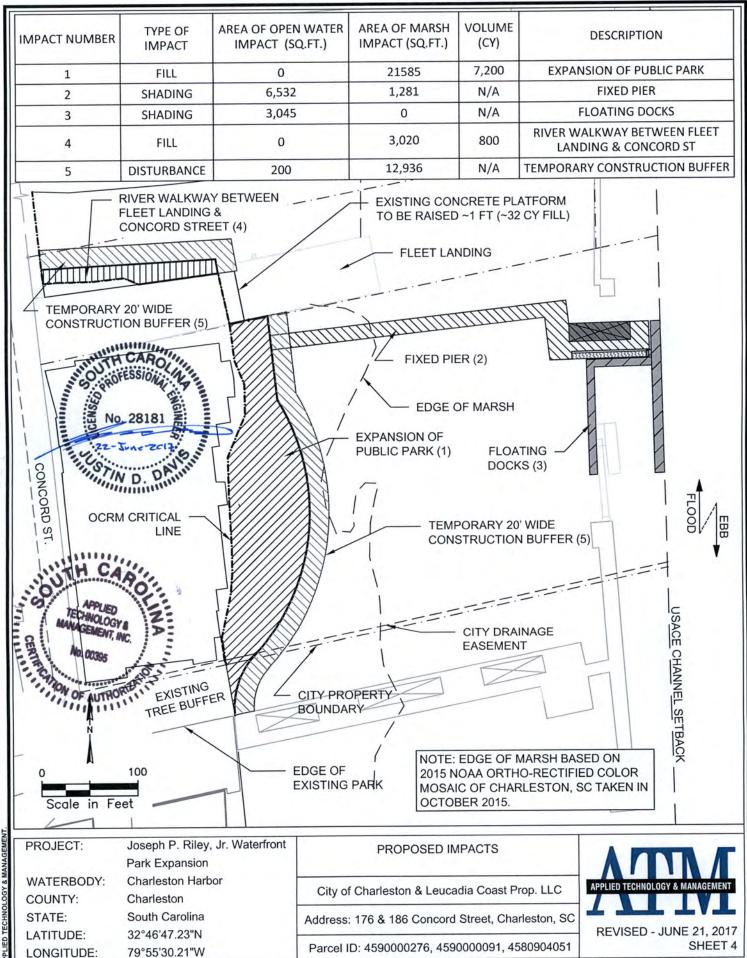
If there are any questions concerning this public notice, please contact Leslie Estill, Project Manager, at (843) 329-8039 or toll free at 1-866-329-8187.



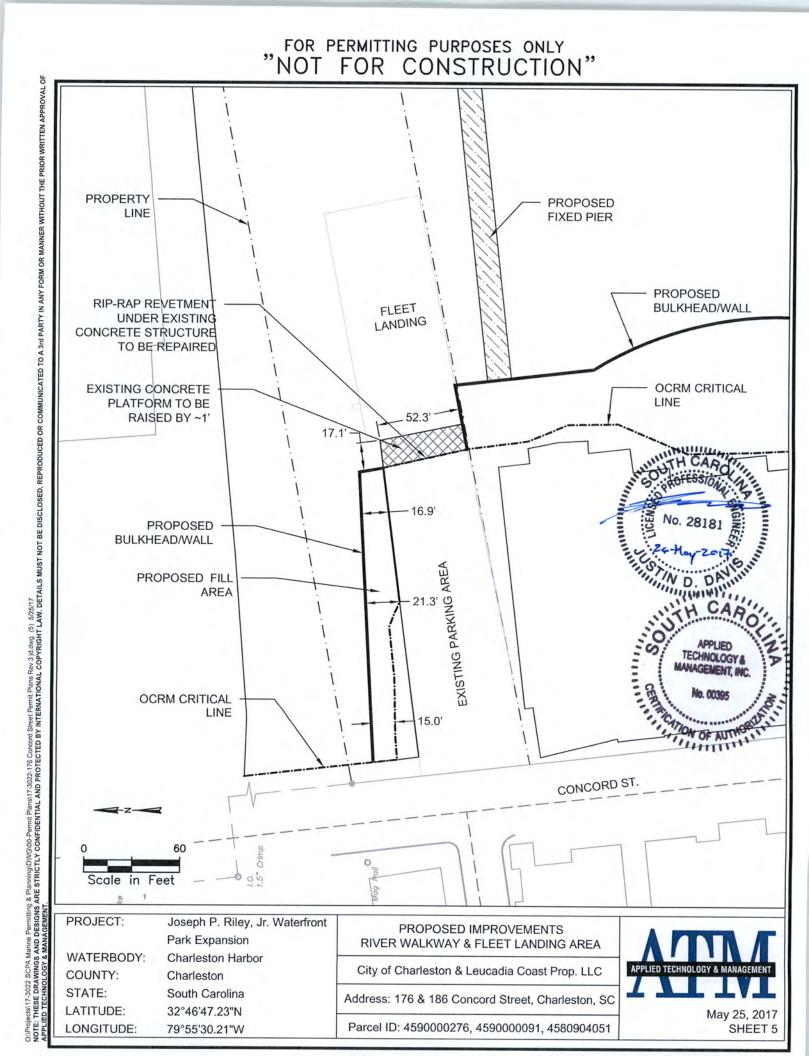
Marine Permiting & PlanningIDWG100-Fermit Plans/17-3022-176 Concord Street Permit Plans Rev 3/J dwg (1) 5/26/17 S AND DESIGNED AS RE STRICTLY CONFIDENTIAL AND PROTECTED BY INTERNATIONAL COPYRIGHT LAW. DETAILS MUST NOT BE DISCLOSED, REPRODUCED OR COMMUNICATED TO A 3rd PARTY IN ANY FORM OR MANNER WITHOUT THE PRIOR WRITTEN APPROVAL OF & MANDERSIENT. 17-3022 SE DRAV ects/17-3 THESE

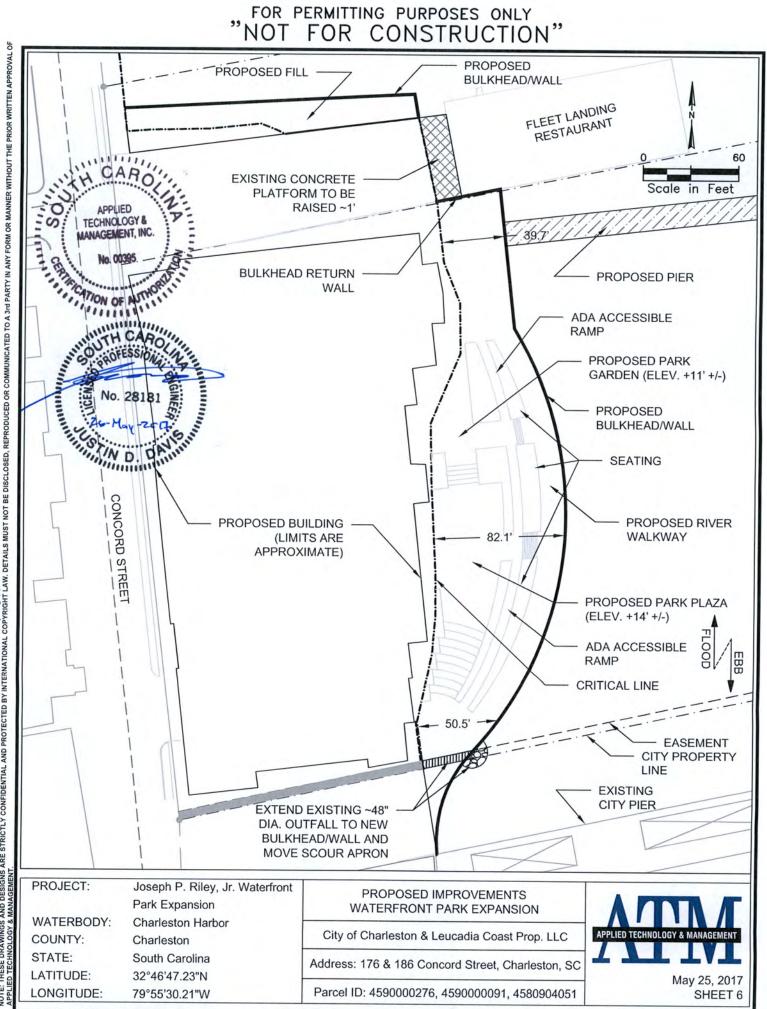






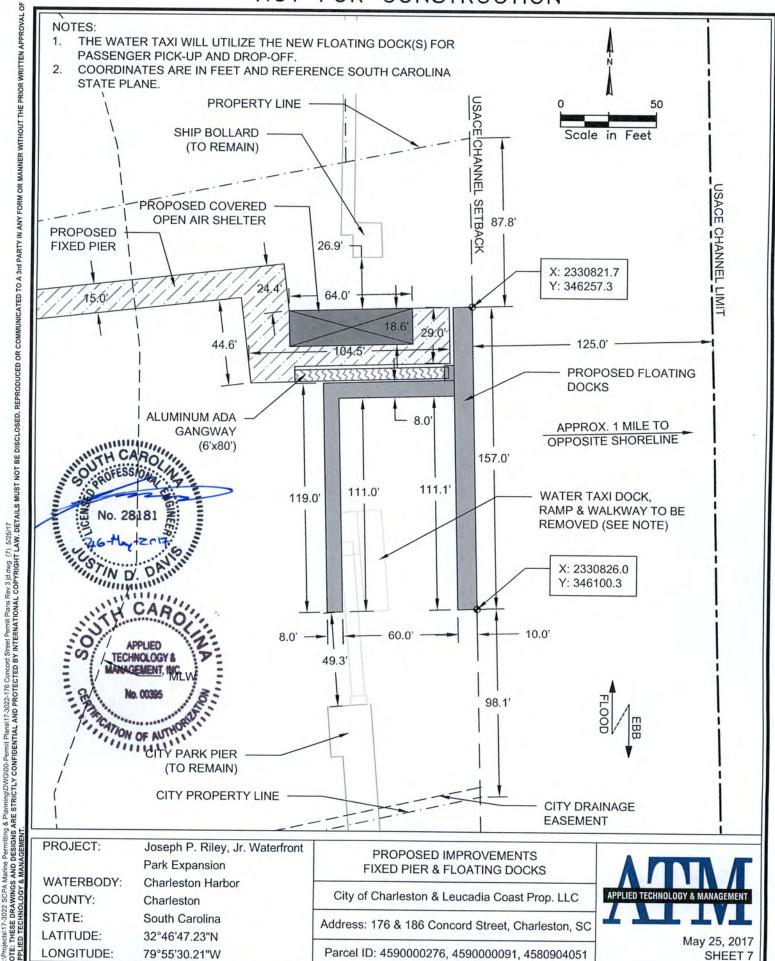
Permitting & PlanningDWG000-Permit Plans 17:3023-176 Concord Street Permit Plans Rev 3 | jd.4wg (4) 6/21/17 DESIONS ARE STRUCTLY CONFIDENTIAL AND PROTECTED BY INTERNATIONAL COPYRIGHT LAW. DETAILS MUST NOT BE DISCLOSED, REPRODUCED OR COMMUNICATED TO A 3rd PARTY IN ANY FORM OR MANNER WITHOUT THE PRIOR WRITTEN APPROVAL WINGS AND





e Permitting & Planning/DWG100-Permit Plans17-3022-176 Concord Street Permit Plans Rev 3 jd.dwg. (6) 5/25/17 DESIGNS ARE STRICTLY CONFIDENTIAL AND PROTECTED BY INTERNATIONAL COPYRIGHT LAW. DETAILS MUST NOT BE DISCLOSED, REPRODUCED OR COMMUNICATED TO A 3rd PARTY IN ANY FORM OR MANNER WITHOUT THE PRIOR WRITTEN APPROVAL OF A17-3022 SCPA Marine P ESE DRAWINGS AND DI TECHNOLOGY & MANA ects/17-3 THESE [ ED TECH

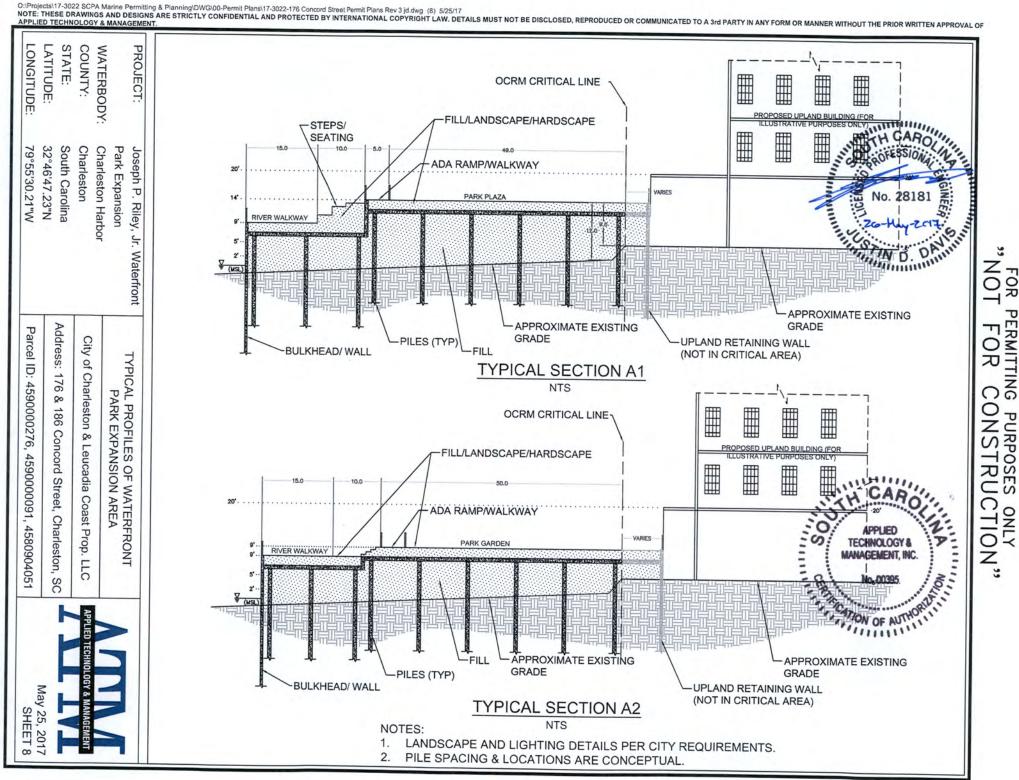
### FOR PERMITTING PURPOSES ONLY NOT FOR CONSTRUCTION" 99



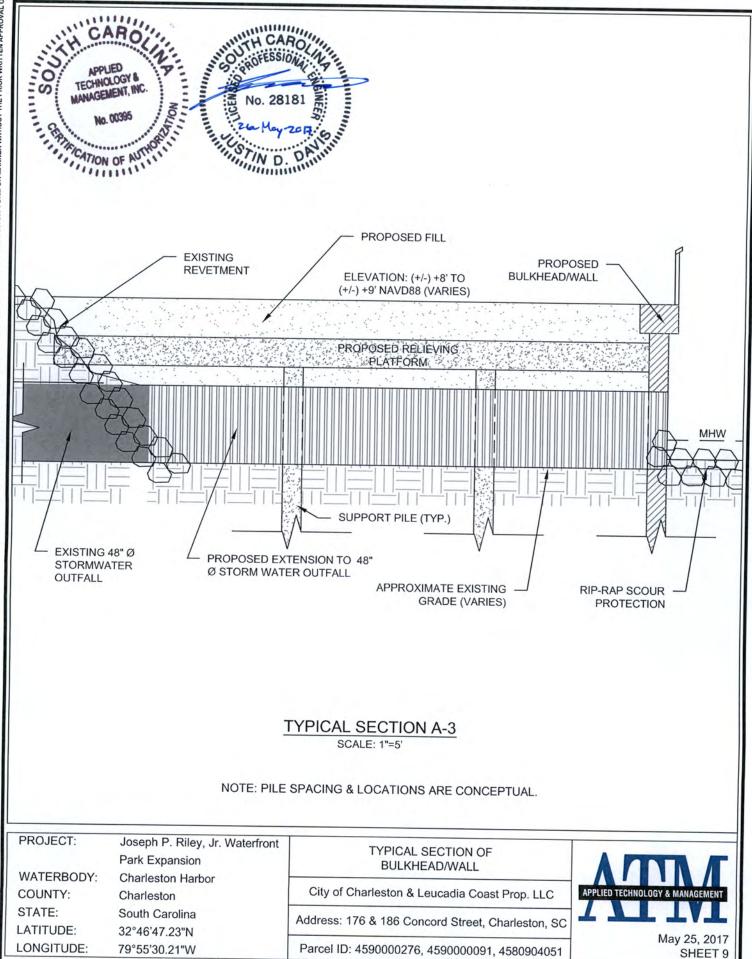
SCPA Marine | WINGS AND D

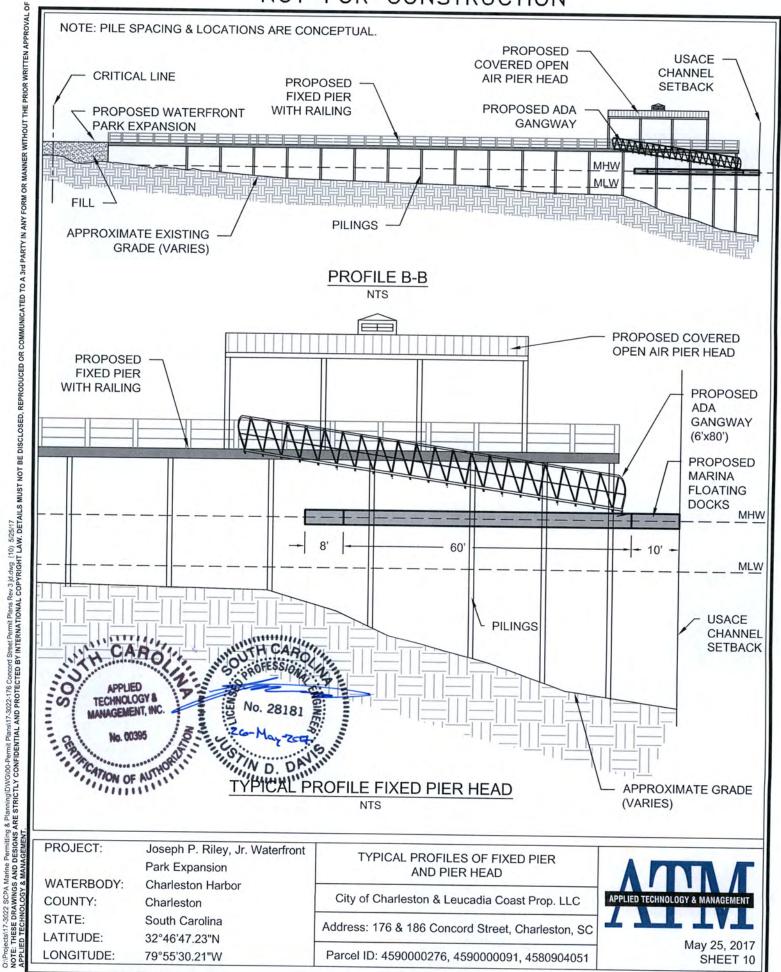
ects/17-3022 ( THESE DRAV ED TECHNOL

SCPA



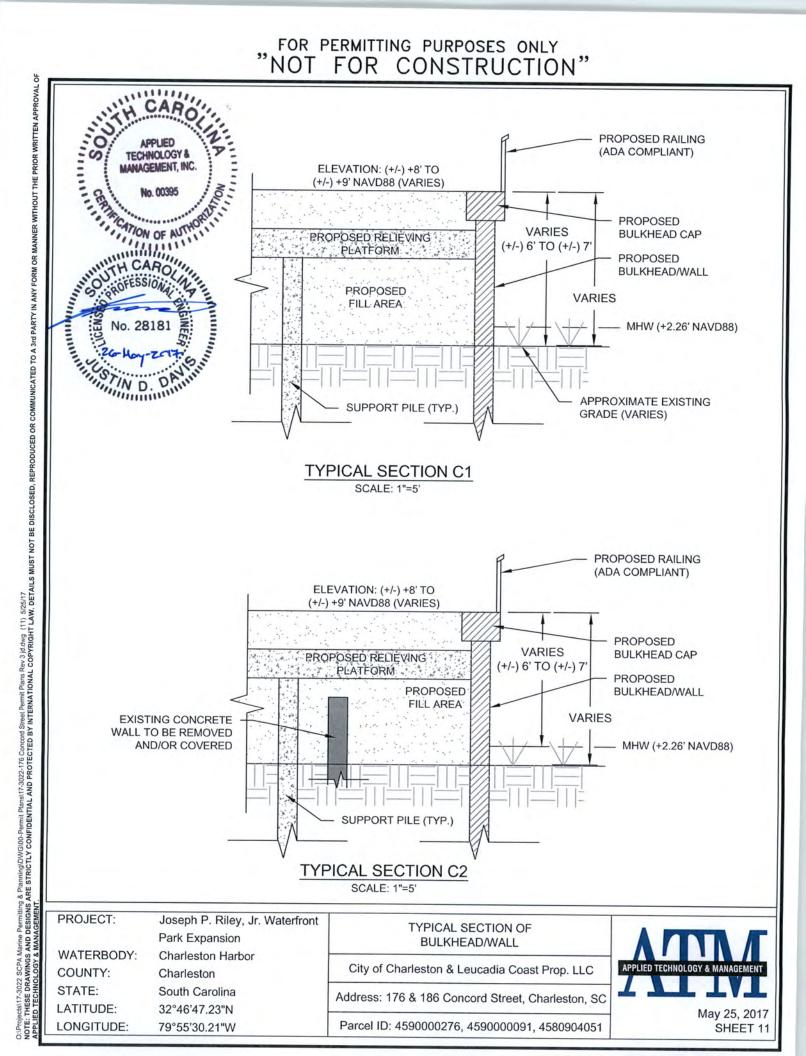


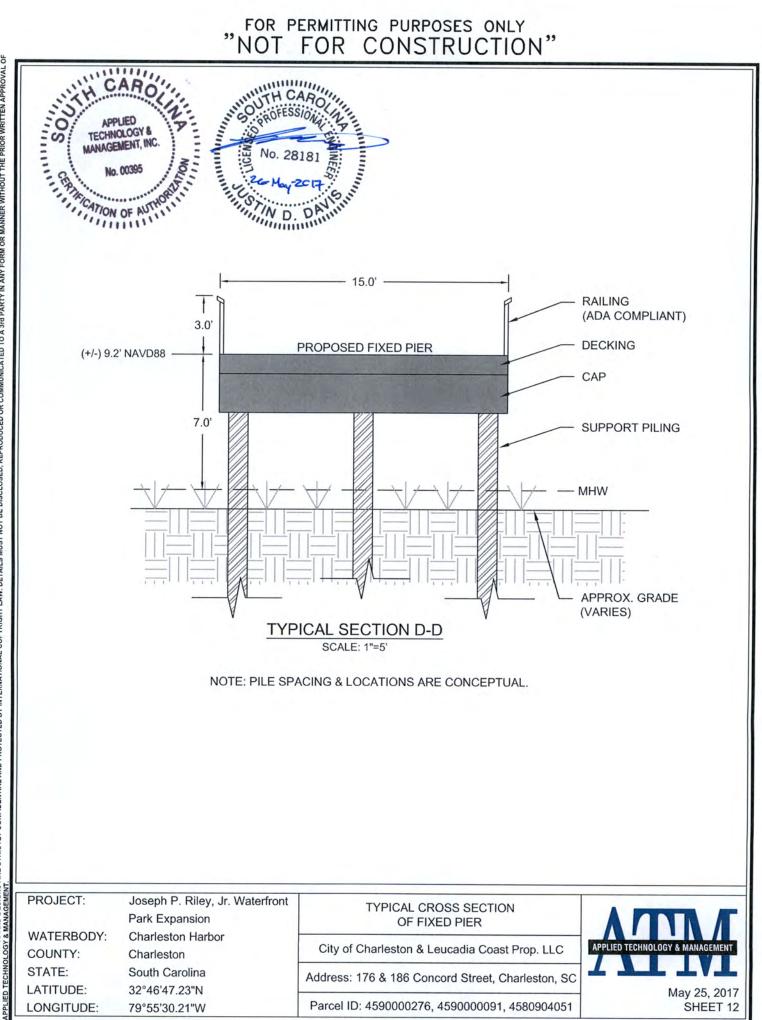




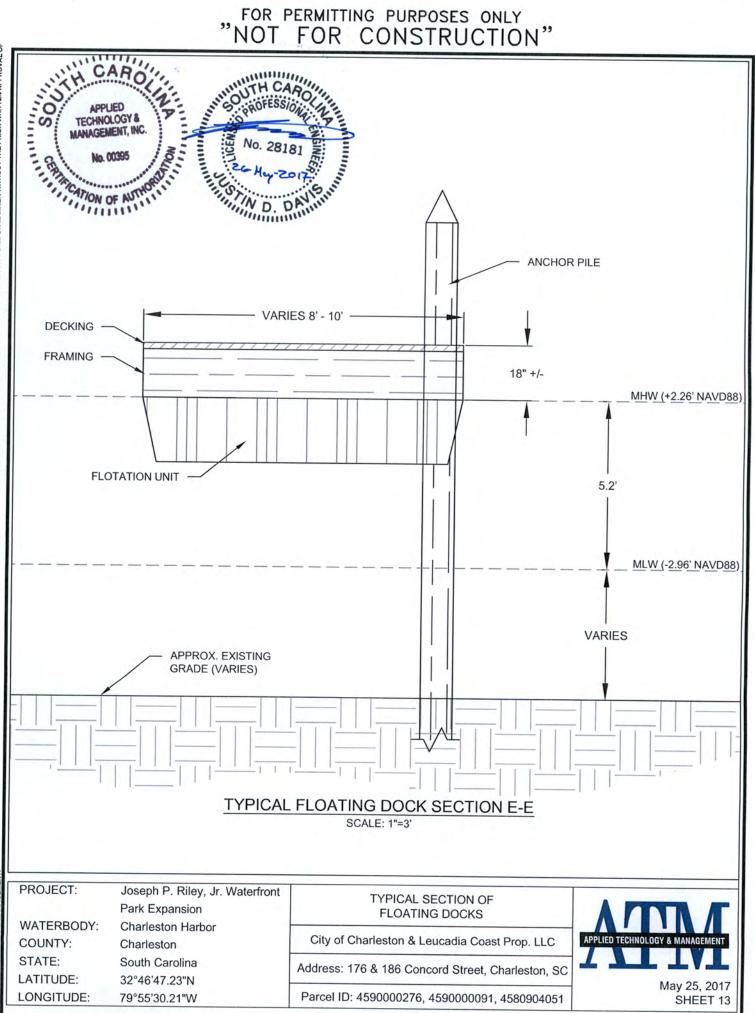
SCPA Marine F AWINGS AND D

Scts/17-3022 (THESE DRAN





TetES173022 SCPA Marine Permitting & PlanningDWG00-Permit Plans17:3022-176 Concord Street Permit Plans Rev 3 (JdAvg (12) 5/26/17 TetES1F20RAWINGS AND DESIGNE ARE STRUCTUY CONFIDENTIAL AND PROTECTED BY INTERNATIONAL COPYRIGHT LAW. DETAILS MUST NOT BE DISCLOSED, REPRODUCED OR COMMUNICATED TO A 3rd PARTY IN ANY FORM OR MANNER WITHOUT THE PRIOR WRITTEN APPROVAL OF ED TECHNOLOGY & MANAGEMENT. O:\Proje



Permitting & PlanningUDWG100-Permit Plans17-3022-176 Conood Street Permit Plans Rev 3 jd.dwg (13) 5/25/17 DESIGNS ARE STRICTLY CONFIDENTIAL AND PROTECTED BY INTERNATIONAL COPYRIGHT LAW. DETAILS MUST NOT BE DISCLOSED, REPRODUCED OR COMMUNICATED TO A 3rd PARTY IN ANY FORM OR MANNER WITHOUT THE PRIOR WRITTEN APPROVAL OF 2 SCPA Marine Perm AWINGS AND DESI DLOGY & MANAGEM 17-3022 R ects/17-3 THESE IOTE:

D TEC

