JOINT PUBLIC NOTICE for PERMIT MODIFICATION

CHARLESTON DISTRICT, CORPS OF ENGINEERS 69A Hagood Avenue Charleston, South Carolina 29403-5107 and

THE S.C. DEPARTMENT OF HEALTH AND ENVIRONMENTAL CONTROL
Office of Ocean and Coastal Resource Management
1362 McMillan Avenue, Suite 400
Charleston, South Carolina 29405

REGULATORY DIVISION

Refer to: P/N #SAC-2013-00708-1IW

24 JUNE 2013

Pursuant to Section 10 of the Rivers and Harbors Act of 1899 (33 U.S.C. 403), and the South Carolina Coastal Zone Management Act (48-39-10 et.seq.) an application for permit modification has been submitted to the Department of the Army and the South Carolina Department of Health and Environmental Control by

PAGE ISLAND, LLC c/o ATLANTIC MARINE CONSTRUCTION 372 COUNTY SHED ROAD BEAUFORT, SOUTH CAROLINA 29906

For a change in use authorization for an existing structure from private use to commercial use, to add a pier head and boat lift to the existing structure and for an after the fact permit authorization to bring the existing structure into compliance with the original permit, SAC 1985-08289, formerly P/N 85-3E-221,

at a location in waters of an unnamed tributary of the

COOPER RIVER

at a location adjacent to the southern end of Page Island in Beaufort County, South Carolina (Latitude 32.128946°, Longitude -80.89667 °)

In order to give all interested parties an opportunity to express their views

NOTICE

is hereby given that written statements regarding the proposed work will be received by the Corps until

15 Days from the Date of this Notice,

and SCDHEC will receive written statements regarding the proposed work until

30 Days from the Date of this Notice

from those interested in the activity and whose interests may be affected by the proposed work.

The proposed work consists of changing the use of the existing structure from private use to commercial use, expanding 16 feet of the existing walkway into a 16' x 16' pierhead and adding a 12' x 13' 4-pole boat lift to

Refer to: P/N #SAC-2013-00708-1IW

24 JUNE 2013

the existing floating dock as shown on sheets 3, 4, and 5 of 5. Issuance of this permit will also bring the existing structure into compliance with the original permit, SAC 1985-08289, formerly P/N 85-3E-221. According to the applicant, the purpose of this project is for commercial kayaking and recreational access to waters of the tributary leading into the Cooper River.

NOTE: Plans depicting the work described in this notice are available and will be provided, upon receipt of a written request, to anyone that is interested in obtaining a copy of the plans for the specific project. The request must identify the project of interest by public notice number and a self-addressed stamped envelope must also be provided for mailing the drawings to you. Your request for drawings should be addressed to the

U.S. Army Corps of Engineers ATTN: REGULATORY DIVISION 69A Hagood Avenue Charleston, South Carolina 29403-5107.

The plans are also available on our website, www.sac.usace.army.mil.

The work shown on this application must also be certified as consistent with applicable provisions of the Coastal Zone Management Program (15 CFR 930). The District Engineer will not process this application to a conclusion until such certification is received. The applicant is hereby advised that supplemental information may be required by the State to facilitate the review. Persons wishing to comment or object to State certification must submit all comments in writing to the South Carolina Department of Health and Environmental Control at the above address within thirty (30) days of the date of this notice.

This initiates the Essential Fish Habitat (EFH) consultation requirements of the Magnuson-Stevens Fishery Conservation and Management Act. Implementation of the proposed project would impact estuarine substrates and emergent wetlands utilized by various life stages of species comprising the red drum, shrimp, and snapper-grouper management complexes. Our initial determination is that the proposed action would not have a substantial individual or cumulative adverse impact on EFH or fisheries managed by the South Atlantic Fishery Management Council and the National Marine Fisheries Service (NMFS). Our final determination relative to project impacts and the need for mitigation measures is subject to review by and coordination with the NMFS.

The District Engineer has consulted the most recently available information and has determined that the project will have no effect on any Federally endangered, threatened, or proposed species and will not result in the destruction or adverse modification of designated or proposed critical habitat. This public notice serves as a request to the U.S. Fish and Wildlife Service and the National Marine Fisheries Service for any additional information they may have on whether any listed or proposed endangered or threatened species or designated or proposed critical habitat may be present in the area which would be affected by the activity, pursuant to Section 7(c) of the Endangered Species Act of 1973 (as amended).

Pursuant to Section 106 of the National Historic Preservation Act (NHPA), this public notice also constitutes a request to Indian Tribes to notify the District Engineer of any historic properties of religious and cultural significance to them that may be affected by the proposed undertaking.

Refer to: P/N #SAC-2013-00708-1IW

24 JUNE 2013

In accordance with the NHPA, the District Engineer has also consulted the latest published version of the National Register of Historic Places for the presence or absence of registered properties, or properties listed as being eligible for inclusion therein, and this worksite is not included as a registered property or property listed as being eligible for inclusion in the Register. To insure that other cultural resources that the District Engineer is not aware of are not overlooked, this public notice also serves as a request to the State Historic Preservation Office to provide any information it may have with regard to historic and cultural resources.

Any person may request, in writing, within the comment period specified in this notice, that a public hearing be held to consider this application. Requests for a public hearing shall state, with particularity, the reasons for holding a public hearing.

The decision whether to issue a permit will be based on an evaluation of the probable impact including cumulative impacts of the activity on the public interest. That decision will reflect the national concern for both protection and utilization of important resources. The benefit which reasonably may be expected to accrue from the project must be balanced against its reasonably foreseeable detriments. All factors which may be relevant to the project will be considered including the cumulative effects thereof; among those are conservation, economics, aesthetics, general environmental concerns, wetlands, historic properties, fish and wildlife values, flood hazards, flood plain values, land use, navigation, shoreline erosion and accretion, recreation, water supply and conservation, water quality, energy needs, safety, food and fiber production and, in general, the needs and welfare of the people. A permit will be granted unless the District Engineer determines that it would be contrary to the public interest. In cases of conflicting property rights, the Corps of Engineers cannot undertake to adjudicate rival claims.

The Corps of Engineers is soliciting comments from the public; Federal, state, and local agencies and officials; Indian Tribes; and other interested parties in order to consider and evaluate the impacts of this activity. Any comments received will be considered by the Corps of Engineers to determine whether to issue, modify, condition or deny a permit for this project. To make this decision, comments are used to assess impacts on endangered species, historic properties, water quality, general environmental effects, and the other public interest factors listed above. Comments are used in the preparation of an Environmental Assessment and/or an Environmental Impact Statement pursuant to the National Environmental Policy Act. Comments are also used to determine the need for a public hearing and to determine the overall public interest of the activity.

If there are any questions concerning this public notice, please contact Debbie King at 843-329-8044 or toll free at 1-866-329-8187.

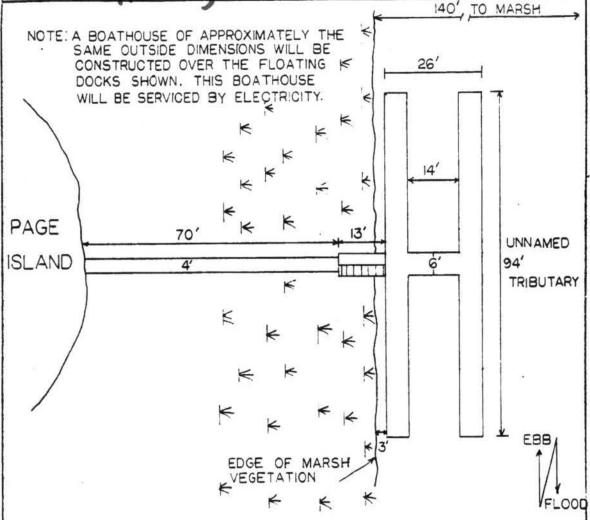
- 1665 TULLIE CIR ATLANTA GA 30329
- MICHAEL OVERTON R800 024 000 0159 0000 2. 8 BAYBERRY LN HILTON HEAD ISL SC 29928

R800 021 000 0158 0000 PAGE ISLAND LLC 8 BAYBERRY LN HILTON HEAD ISL SC 29928 COUNTY OF: BEAUFORT STATE: SOUTH CAROLINA

JOS# 39854-1 DSGN 7

DATE: 1/16/2013

Previously Authorized, construction window closed, no longer valid



when it was a line of

PLAN VIEW NO SCALE

SAC 2013-00708-1IW (formerly 85-3E-221) Page Island, LLC dock modification June 20, 2013 Sheet 2 of 5 ATTACHMENT A

May 13, 1986, expired 85-3E-221 5-13-89



GASQUE & ASSOCIATES INC. LAND SURVEYORS & PLANNERS

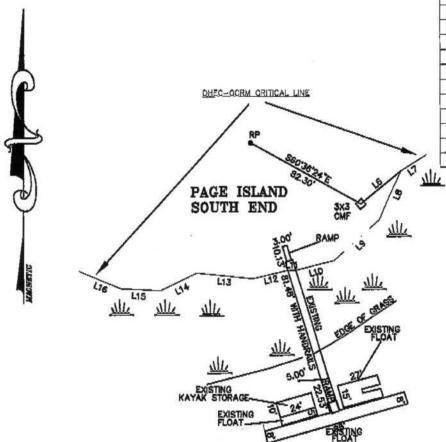
28 PROFESSIONAL VILLAGE CIRCLE, BEAUFORT, S.C. P.O. BOX 1363, BEAUFORT, S.C. PHONE (843) 522-1798

DHEC-CORM CRITICAL LINE

THE AREA SHOWN ON THIS PLAT IS A PREPRESENTATION OF DEPARTMENT PERMIT AUTHORITY ON THE SUBJECT PROPERTY. ORITICAL AREAS BY THEIR NATURE ARE DYNAMIC AND SUBJECT TO CHANGE OVER TIME. BY DELINEATING THE PERMIT AUTHORITY OF THE DEPARTMENT, THE DEPARTMENT IN NO WAY WAIVES IT'S RIGHT TO ASSENT PERMIT JURISDICTION AT ANY TIME IN ANY CRITICAL AREA ON THE SUBJECT PROPERTY WHETHER SHOWN HEREON OR NOT.

SIGNATURE

THE CRITICAL LINE SHOWN ON THE PLAT IS VALID FOR FIVE YEARS FROM THE DATE OF THIS SIGNATURE, SUBJECT TO THE OXUDINARY LANGUAGE ABOVE.



LINE TABLE BEARING LINE LENGTH 33.98 L6 N50°34'55"E L7 19.23 N57'33'37"E L8 21.59 N24'31'45"E N48'06'31"E L9 39.90 25.35 L10 N75'44'16"E L11 6.15 N87"28'44"E 23.04 L12 N76"32'44"E 36.77 L13 S84'01'18"E 26.07 L14 N63'16'33"E L15 25.61 S86"47'40"E L16 29.25 S67'14'48"E

SAC 2013-00708-1IW (formerly 85-3E-221) Page Island, LLC dock modification June 20, 2013 Sheet 3 of 5

TRIBUTARY OF THE FLOOD COOPER RIVER

SURVEYOR SIGNED HEREON IS CHARGED WITH SURVEY MATTERS AND THE PHYSICAL DRAWING ON A COMPUTER DRAFTING SYSTEM ONLY. THIS IS NOT A DESIGN OR INTENDED TO BE ONE. ALL DESIGNOS THAT ARE NOT SURVEY MATTERS IS PROVIDED BY OTHERS.

ADJACENT PROPERTY OWNERS:

- MARY S. RAY R800 021 000 0015 0000 1665 TULLIE CIR ATLANTA GA 30329
- 2. MICHAEL OVERTON R800 024 000 0159 0000 8 BAYBERRY LN HILTON HEAD ISL SC 29928



R800 021 000 0158 0000 PAGE ISLAND LLC 8 BAYBERRY LN HILTON HEAD ISL SC 29928 DOCK PERMIT SURVEY

COOPER RIVER AT: ON PAGE ISLAND

COUNTY OF: BEAUFORT STATE: SOUTH CAROLINA

JOB# 39854-1 DSGN 7

DATE: 1/16/2013

SHEET # 1 OF 3

GASQUE & ASSOCIATES, NO. LANDING OF AUTHORISMENT OF AUTHORISME

GASQUE & ASSOCIATES INC. LAND SURVEYORS & PLANNERS

28 PROFESSIONAL VILLAGE CIRCLE, BEAUFORT, S.C. P.O. BOX 1363, BEAUFORT, S.C. PHONE (843) 522-1798

> LINE TABLE LINE LENGTH BEARING 33.98 L6 N50'34'55"E L7 19.23 N57'33'37"E L8 21.59 N24'31'45"E L9 39.90 N48'06'31"E L10 25.35 N75'44'16"E L11 6.15 N87'28'44"E L12 23.04 N76'32'44"E L13 36.77 \$84'01'18"E L14 26.07 N63'16'33"E L15 25.61 S86'47'40"E L16 29.25 \$67"14"48"E



EXISTING KAYAK FLOA EXISTING MOORAGE FLOAT

PROPOSED 12'X13'

FLOOD EBB
TRIBUTARY OF THE
COOPER RIVER

EXISTING

SAC 2013-00708-1IW (formerly 85-3E-221) Page Island, LLC dock modification June 20, 2013

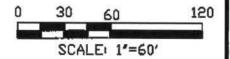
SURVEYOR SIGNED HEREON IS CHARGED WITH SURVEY MATTERS AND THE PHYSICAL DRAWING ON A COMPUTER DRAFTING SYSTEM ONLY. PMIS IS NOT A DESIGN OR INTENDED TO BE ONE. ALL DEPICTIONS THAT ARE NOT SURVEY MATTERS IS PROVIDED BY OTHERS.

Proposed Additions

ADJACENT PROPERTY OWNERS:

Sheet 4 of 5

- 1. MARY S. RAY R800 021 000 0015 0000 1665 TULLIE CIR ATLANTA GA 30329
- 2. MICHAEL OVERTON R800 024 000 0159 0000 8 BAYBERRY LN HILTON HEAD ISL SC 29928



R800 021 000 0158 0000 PAGE ISLAND LLC 8 BAYBERRY LN HILTON HEAD ISL SC 29928 DOCK PERMIT SURVEY

IN: COOPER RIVER AT: ON PAGE ISLAND

COUNTY OF: BEAUFORT STATE: SOUTH CAROLINA

JOB# 39854-1 DSGN 7

DATE: 1/16/2013

