# JOINT PUBLIC NOTICE

# CHARLESTON DISTRICT, CORPS OF ENGINEERS 1949 Industrial Park Road Room 140 Conway, South Carolina 29526 and

THE S.C. DEPARTMENT OF HEALTH AND ENVIRONMENTAL CONTROL
Water Quality Certification and Wetlands Section
2600 Bull Street
Columbia, South Carolina 29201

REGULATORY DIVISION Refer to: SAC-2022-01672

31 March 2023

Pursuant to Sections 401 and 404 of the Clean Water Act (33 U.S.C. 1344), and the South Carolina Coastal Zone Management Act (48-39-10 et.seq.), an application has been submitted to the Department of the Army and the S.C. Department of Health and Environmental Control by

Mr. Peter Saydam Ironclad Construction, LLC 8601 Cedar Rd Chesterland, Ohio 44026

for a permit to place fill material into freshwater wetlands associated with

#### **COOSAW CREEK**

located at 8680 Dorchester Road, North Charleston, Dorchester County, South Carolina (Latitude: 32.923°, Longitude: -80.1208°), **Ladson Quad**.

In order to give all interested parties an opportunity to express their views

#### NOTICE

is hereby given that written statements regarding the proposed work will be received by the **Corps** until

15 Days from the Date of this Notice,

and **SCDHEC** will receive written statements regarding the proposed work until

# 30 Days from the Date of this Notice

from those interested in the activity and whose interests may be affected by the proposed work.

NOTE: This public notice and associated plans are available on the Corps' website at: <a href="http://www.sac.usace.army.mil/Missions/Regulatory/PublicNotices">http://www.sac.usace.army.mil/Missions/Regulatory/PublicNotices</a> .

#### **Applicant's Stated Purpose**

According to the applicant, the purpose of the proposed project is to provide for the continuing needs for retail space especially enjoyable by families residing in the metropolitan Charleston area.

#### **Project Description**

The proposed work consists of the discharge of fill material into 1.66 acres of wetlands and the excavation of 0.10 acres of wetlands for the construction of a commercial retail building and attendant features. In detail, the proposed work involves the placement of fill material into 0.80 acres of wetlands for the construction of a commercial retail building and the placement of fill material into 0.86 acres of wetlands for attendant features and parking. Additionally, 0.10 acres of wetlands will be excavated for the construction of a stormwater retention basin.

#### **Avoidance and Minimization**

The applicant has stated that the proposed project will avoid and/or minimize impacts to the aquatic environment by situating the proposed building in the northwestern section of the parcel avoiding 0.12-acre disturbance of wetlands in the southeastern section of the parcel. Additionally, the stormwater retention basin has been placed along the eastern border of the property connecting to the SCDOT drainage ditch in the back, creating a natural way for it to continue to drain properly.

#### **Proposed Compensatory Mitigation**

The applicant has proposed to mitigate for impacts to wetlands and/or waters of the United States by purchasing 16 wetland mitigation credits from a Corps approved mitigation bank.

#### South Carolina Department of Health and Environmental Control

The District Engineer has concluded that the discharges associated with this project, both direct and indirect, should be reviewed by the certifying authority, South Carolina Department of Health and Environmental Control, in accordance with provisions

of Section 401 of the Clean Water Act (CWA). The CWA Section 401 Certification Rule (Certification Rule, 40 CFR 121), effective September 11, 2020, requires certification, or waiver, for any license or permit that authorizes an activity that may result in a discharge. The scope of a CWA Section 401 Certification is limited to assuring that a discharge from a Federally licensed or permitted activity will comply with water quality requirements. The applicant is responsible for requesting certification and providing required information to the certifying authority. In accordance with Certification Rule part 121.12, the Corps will notify the U.S. Environmental Protection Agency Administrator when it has received a Department of the Army (DA) permit application and the related certification. The Administrator is responsible for determining if the discharge may affect water quality in a neighboring jurisdiction. The DA permit may not be issued pending the conclusion of the Administrator's determination of effects on neighboring jurisdictions.

The work shown on this application must also be certified as consistent with applicable provisions of the Coastal Zone Management Program (15 CFR 930). This activity may also require evaluation for compliance with the S. C. Construction in Navigable Waters Permit Program. State review, permitting and certification is conducted by the S. C. Department of Health and Environmental Control. The District Engineer will not process this application to a conclusion until such certifications are received. The applicant is hereby advised that supplemental information may be required by the State to facilitate the review.

### **Essential Fish Habitat**

This notice initiates the Essential Fish Habitat (EFH) consultation requirements of the Magnuson-Stevens Fishery Conservation and Management Act. Implementation of the proposed project would impact 1.76 acres of freshwater wetlands upstream of estuarine substrates and emergent wetlands utilized by various life stages of species comprising the shrimp, and snapper-grouper management complexes. The District Engineer's initial determination is that the proposed action would not have a substantial individual or cumulative adverse impact on EFH or fisheries managed by the South Atlantic Fishery Management Council and the National Marine Fisheries Service (NMFS). The District Engineer's final determination relative to project impacts and the need for mitigation measures is subject to review by and coordination with the NMFS.

# **Endangered Species**

Pursuant to the Section 7 of the Endangered Species Act of 1973 (as amended), the Corps has reviewed the project and based on the location of the project and available information, the following species may be present in the County(s) where the work will occur: American wood stork (*Mycteria americana*), Northern long-eared bat (*Myotis septentrionalis*), red-cockaded woodpecker (*Picoides borealis*), Atlantic sturgeon (*Acipenser oxyrinchus*), and shortnose sturgeon (*Acipenser brevirostrum*).

Based on all information provided by the applicant and the most recently available information, the District Engineer has determined the following:

The project will have <u>no effect</u> on red-cockaded woodpecker (*Picoides borealis*), Atlantic sturgeon (*Acipenser oxyrinchus*), and shortnose sturgeon (*Acipenser brevirostrum*) and will not result in the destruction or adverse modification of designated or proposed critical habitat.

The project <u>is not likely to adversely affect</u> the American wood stork (*Mycteria americana*) and Northern long-eared bat (*Myotis septentrionalis*) or result in the destruction or adverse modification of designated or proposed critical habitat. This public notice serves as a request for written concurrence from the U.S. Fish and Wildlife Service and/or the National Marine Fisheries Service on this determination.

This public notice serves as a request to the U.S. Fish and Wildlife Service and the National Marine Fisheries Service for any additional information they may have on whether any listed or proposed endangered or threatened species or designated or proposed critical habitat may be present in the area which would be affected by the activity.

### <u>Cultural Resources</u>

Pursuant to Section 106 of the National Historic Preservation Act (NHPA), this public notice also constitutes a request to Indian Tribes to notify the District Engineer of any historic properties of religious and cultural significance to them that may be affected by the proposed undertaking.

In accordance with Section 106 of the NHPA, the District Engineer has consulted South Carolina ArchSite (GIS), for the presence or absence of historic properties (as defined in 36 C.F.R. 800.16)(/)(1)), and has initially determined that no historic properties are present; therefore, there will be no effect on historic properties. To ensure that other historic properties that the District Engineer is not aware of are not overlooked, this public notice also serves as a request to the State Historic Preservation Office and any other interested parties to provide any information they may have with regard to historic properties. This public notice serves as a request for concurrence within 30 days from the SHPO (and/or Tribal Historic Preservation Officer).

### **Corps' Evaluation**

The decision whether to issue a permit will be based on an evaluation of the probable impact including cumulative impacts of the proposed activity on the public interest and will include application of the guidelines promulgated by the Administrator, Environmental Protection Agency (EPA), under authority of Section 404(b) of the Clean Water Act and, as appropriate, the criteria established under authority of Section 102 of the Marine Protection, Research and Sanctuaries Act of 1972, as amended. That decision will reflect the national concern for both protection and utilization of important resources. The benefit which reasonably may be expected to accrue from the project must be balanced against its reasonably foreseeable detriments. All factors which may be relevant to the project will be considered including the cumulative effects thereof; among those are

conservation, economics, aesthetics, general environmental concerns, wetlands, historic properties, fish and wildlife values, flood hazards, flood plain values, land use, navigation, shoreline erosion and accretion, recreation, water supply and conservation, water quality, energy needs, safety, food and fiber production and, in general, the needs and welfare of the people. A permit will be granted unless the District Engineer determines that it would be contrary to the public interest. In cases of conflicting property rights, the Corps cannot undertake to adjudicate rival claims.

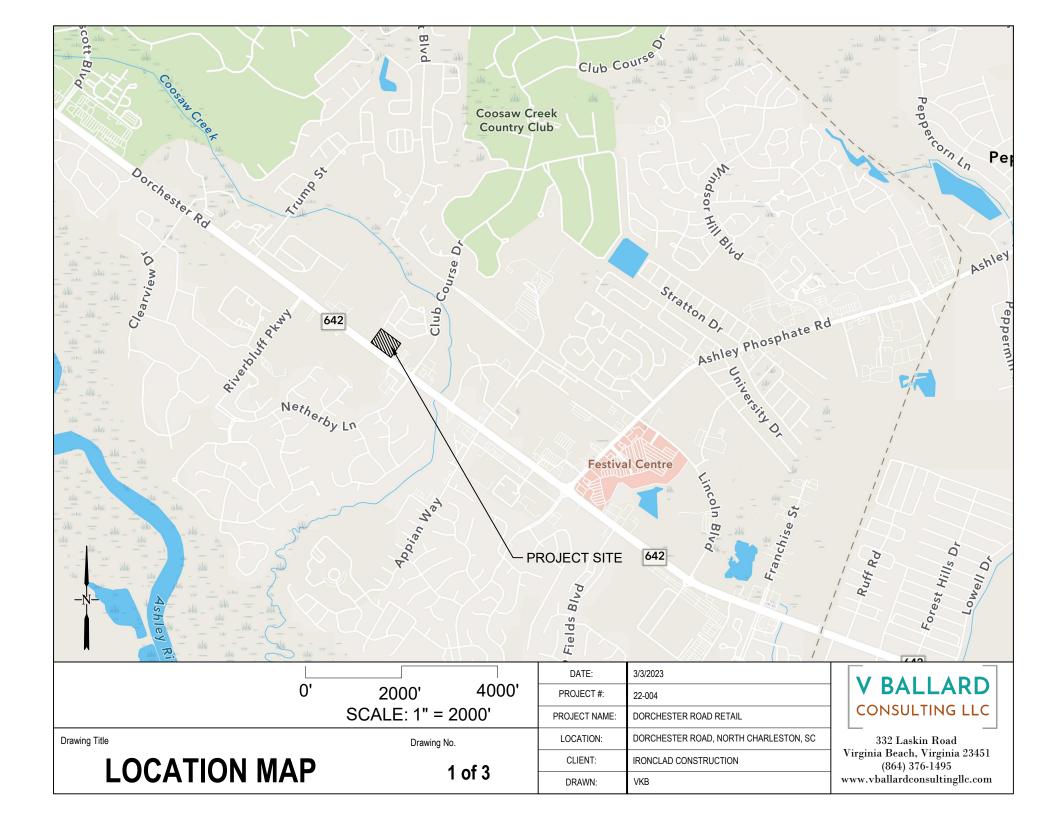
# **Solicitation of Public Comment**

The Corps is soliciting comments from the public; Federal, state, and local agencies and officials; Indian Tribes; and other interested parties in order to consider and evaluate the impacts of this activity. Any comments received will be considered by the Corps to determine whether to issue, modify, condition or deny a permit for this project. To make this decision, comments are used to assess impacts on endangered species, historic properties, water quality, general environmental effects, and the other public interest factors listed above. Comments are used in the preparation of an Environmental Assessment and/or an Environmental Impact Statement pursuant to the National Environmental Policy Act. Comments are also used to determine the need for a public hearing and to determine the overall public interest of the activity. Any person may request, in writing, within the comment period specified in this notice, that a public hearing be held to consider this application. Requests for a public hearing shall state, with particularity, the reasons for holding a public hearing.

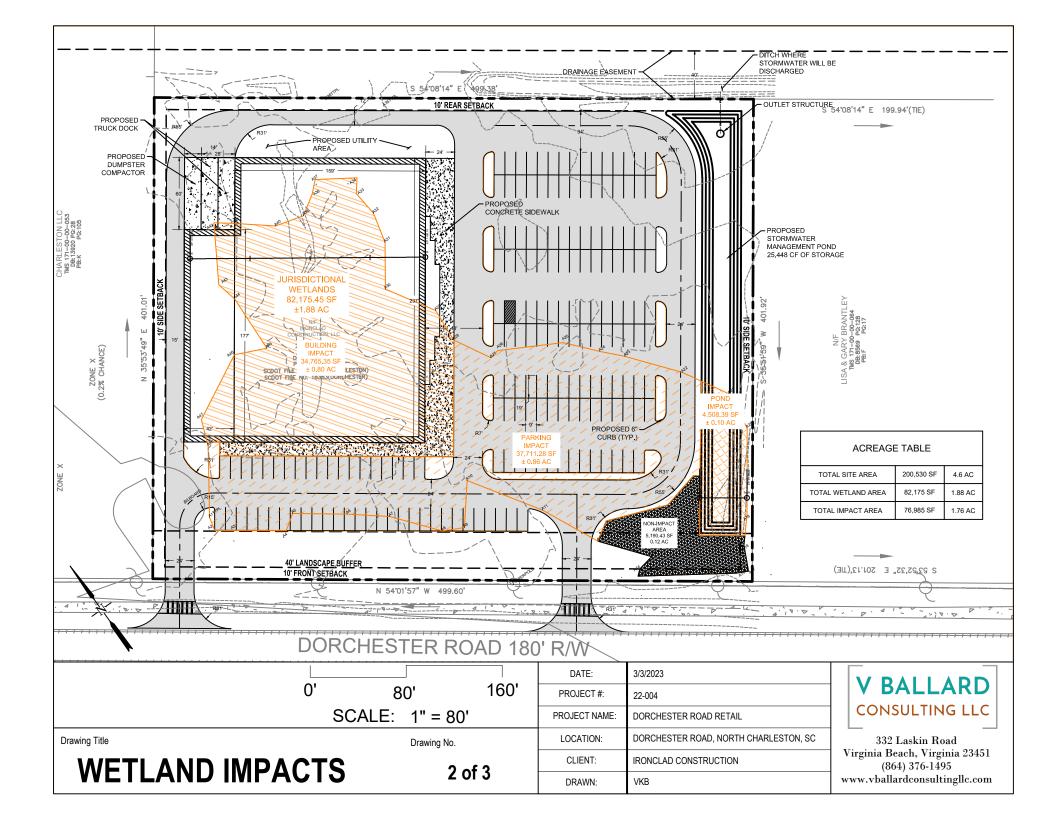
Please submit comments in writing, identifying the project of interest by public notice/file number (SAC-2022-01672), to Megan.N.Jackson@usace.army.mil or the following address:

U.S. Army Corps of Engineers ATTN: REGULATORY DIVISION 1949 Industrial Park Road Room 140 Conway, South Carolina 29526

If there are any questions concerning this public notice, please contact Megan N. Jackson, Project Manager, at (843) 365-4239 or by email at Megan.N.Jackson@usace.army.mil.



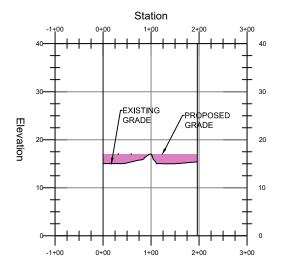




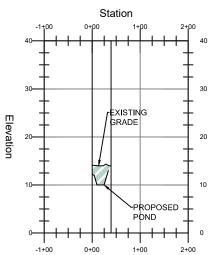
#### PARKING PROFILE

# Station rPROPO\$ED GRADE Elevation EXISTING GRADE 3+00

#### **BUILDING PROFILE**



#### POND PROFILE



# PARKING APPROXIMATE WETLAND IMPACT VOLUME

CUT = 1,030 CY FILL = 119 CY NET = 911 CY EXPORT CUT

#### **BUILDING APPROXIMATE** WETLAND IMPACT VOLUME

**CUT = 112 CY FILL = 574 CY** NET = 462 CY IMPORT FILL

# POND APPROXIMATE WETLAND IMPACT VOLUME

**CUT = 499 CY** FILL = 0 CY NET = 499 CY EXPORT CUT

FILL SECTION		DATE:	3/3/2023	
CUT SECTION		PROJECT #:	22-004	
		PROJECT NAME:	DORCHESTER ROAD RETAIL	
Drawing Title	Drawing No.	LOCATION:	DORCHESTER ROAD, NORTH CHARLESTON, SC	
l		OLIENT	IDONOLAD CONCEDUCTION	ı

**WETLAND SECTION** 

3 of 3

CLIENT: IRONCLAD CONSTRUCTION VKB DRAWN:

**V BALLARD CONSULTING LLC** 

332 Laskin Road Virginia Beach, Virginia 23451 (864) 376-1495 www.vballard consulting llc.com